Logan Woods Preserve Land Management Plan Updated 2020



Managed by:

Conservation Collier Program

Collier County

January 2020 – January 2030 (10-year plan)

Prepared by:

Collier County Parks and Recreation Department
Conservation Collier Program Staff
January 2020

Logan Woods Preserve

Land Management Plan Executive Summary

Lead Agency: Collier County Board of County Commissioners, Conservation Collier Program

Property included in this Plan: "Logan Woods Preserve"

Preserve consists of two adjoining parcels in Section 16, Township 49, and Range 26.

Folio Number Brief Legal Des		Brief Legal Description*
	38391080002	GOLDEN GATE EST UNIT 34 S 150FT OF TR 16 OR 1389 PG 1728
	38391000008	GOLDEN GATE EST UNIT 34 TR 15

^{*} Full legal description provided in Appendix 1

Acreage Breakdown: Does not include the County's Transportation Department Right of Way Easement

General Vegetative Communities	Acreage
Wetlands	1.5
Uplands	4.4
TOTAL	5.9

Management Responsibilities:

Agency: Collier County - Conservation Collier Program

Designated Land Use: Conservation and natural resource-based recreation

Unique Features: Green space in an urbanized area

Management Goals:

Goal 1: Significantly reduce human impacts to indigenous flora and fauna

Goal 2: Maintain a vegetation/wildlife monitoring program

Goal 3: Remove or control populations of invasive, exotic or problematic flora and fauna

Goal 4: Restore native vegetation and maintain natural habitats

Goal 5: Develop a plan for public use

Goal 6: Facilitate uses of the site for educational purposes

Goal 7: Provide a plan for security and disaster preparedness

Public Involvement: When management actions to be taken have potential to impact neighbors, Neighborhood involvement will be sought through direct mailing notices for public meetings to to owners of properties that border the preserve and are within the surrounding neighborhood. One public meeting was held in the spring of 2008 to review this plan. Staff will seek volunteers (e.g., neighbors, local Boy and Girl Scout troops, Collier County Sheriff's Weekender Program, and the Logan Woods Homeowners Association) for projects such as, trail maintenance, trail monitoring and replanting, if necessary.

Table of Contents

Land Management Plan Executive Summary	2
List of Tables	4
List of Figures	4
List of Appendices	5
1.0 Introduction	6
1.1 Conservation Collier: Land Acquisition Program and Management Authority	7
1.2 Purpose and Scope of Plan	7
1.3 Location of the Logan Woods Preserve	7
1.4 Regional Significance of the Logan Woods Preserve	9
1.5 Nearby Public Lands and Designated Water Resources	11
2.0 Natural Resources	12
2.1 Physiography	12
2.1.1 Topography and Geomorphology	
2.1.2 Soils	
2.2 Climate	15
2.3 Natural Plant Communities	
2.3.1 Uplands: Upland Hardwood Forests	
2.3.2 Uplands: Cypress – Pine – Cabbage Palm 2.4 Native Plant and Animal Species	
2.4.1 Plant Species	
2.4.2 Animal Species	
2.5 Listed Species	
2.5.1 Listed Plant Species	
2.6 Invasive Non-native and Problem Species	
2.6.1 Invasive and Problem Plant Species	
2.6.2 Invasive and Problem Animal Species	24
3.0 Previous and Current Use of the Preserve; Adjacent Land Uses	27
3.1 Previous and Current Use	27
3.2 Cultural, Historical and Archeological Resource Protection	27
3.3 Current Adjacent Land Uses	28
3.4 Major Accomplishments During Previous Years	29
4.0 Future Use of the Logan Woods Preserve Including Management Issu	es, Goals

4.1 Management Plan Framework	33
4.1.1 Preserve Manager: Contact Information	33
4.2 Planned Uses and Assessment of their Impacts	33
4.2.1 Identification of Public Uses Consistent with Preservation, Restoration, and Conse of the Resources	ervation
4.3 Desired Future Conditions	34
4.4 Goals for the 10-year period 2008-2018	34
4.5 Operational Plan for the Logan Woods Preserve	43
4.5.1 Maintenance	
4.5.2 Estimated Annual Costs and Funding Sources	
4.5.3 Potential for Contracting Restoration and Management Activities by Private Vend	
5.0 Literature Cited	45
List of Tables	
Table 1: Acquisition History and Status of Logan Woods Preserve	6 7
Table 2: Public Lands Located near the Logan Woods Preserve	11 12
Table 4: Breeding Bird Species Recorded in the Belle Meade NW Quadrangle Encompas	sing the
Logan Woods Preserve (* = non-indigenous)	
Table 3: Bird Species Recorded at the Logan Woods Preserve	
Table 5: Listed Plant Species Detected at the Logan Woods Preserve	
Table 6: Invasive Plant Species at Logan Woods Preserve	
Table 7: Major Accomplishments Since the Acquisition of the Logan Woods Preserve Table 8: Invasive, Exotic Plant Species Control Plan for the Logan Woods Preserve: Ca	
speciesspecies Control Flant for the Logan woods Fleseive. Ca	
Table 9: Estimated Budget Table	
Table 10: Potential Contracting for Restoration and Management Activities	
List of Figures	
Figure 1: General Location of Logan Woods Preserve	9
Figure 2: Conservation Collier Preserves and Designated State and Federal Land or	
Conservation Easements Existing in Collier County	10
Figure 3: General Views of Logan Woods Preserve Before and After Extensive Exotic Removal	
Figure 4: Existing Conditions Preserves and Protected lands in the Vicinity of Logan Wo	
Preserve	
Figure 5: Soil Units at the Logan Woods Preserve	15
Figure 6: Distribution of Main Natural Communities in the Logan Woods Preserve	
Figure 7: Logan Woods FL Natural Areas Inventory Exotics Cover	
Figure 8: Historical Aerial Photographs.	
Figure 9: Areas Contiguous to the Logan Woods Preserve.	
Figure 10: Exotic Removal Partnership Areas	
Figure 12. Logan Woods Preserve Conceptual Master Plan	
Tames and modern to come a receive Compensation and a reminer of reminer to the comment of the c	

List of Appendices

Appendix 1: Legal Description of the Logan Woods Preserve	.50
Appendix 2: List of Plant Species Observed at the Logan Woods Preserve	
Appendix 3: Florida Natural Areas Inventory (FNAI) Managed Area Tracking Record and	
Element Occurrence Summary; FNAI ranking system explanation	.54
Appendix 4: Description/ Biology of Category I Invasive, Exotic Plants Found on the Logan	
Woods Preserve	56
Appendix 5. Before and After (Exotic Removal) Photographs Taken at Three Photo Point	
Locations Established for Logan Woods Preserve	.57

1.0 Introduction

The Logan Woods Preserve is a natural area within the urban boundary of Collier County, Florida. The property is made up of two parcels, which total 7.49 acres in size, out of which the County Transportation Department has partnered with Conservation Collier to buy 1.8 acres of road easements, leaving a total of 5.69 acres for conservation. Extensive exotic removal was completed on the property in 2007, and the remaining vegetative community consists of Pine, Cypress and Cabbage palm.

A site assessment to determine compliance with Conservation Collier's initial screening criteria was conducted on August 21, 2003, and the Conservation Collier Program purchased the property on October 14, 2005. Previously known as the "McIntosh Trust" property, for the previous owners, it was renamed Logan Woods Preserve in November 2006. The County holds fee simple title to the Logan Woods Preserve. The Conservation Collier program manages these lands under authority granted by the Conservation Collier Ordinance 2002-63 as amended (available from www.municode.com). Initial acquisition activities are summarized in Table 1.

	Table 1: Acquisition History and Status of Logan Woods Preserve				
Year	Benchmark				
2000	Environmental Assessment Report done by Southern Biomes, Inc. (for prior owners)				
2003	Property nominated to the Program - Initial Site Assessment completed by Conservation Collier Staff				
2003	Approval of Initial Criteria Screening Report by the Conservation Collier Land Acquisition Advisory Committee (CCLAAC)				
2003	Property Ranked by CCLAAC and Board of County Commissioners (BCC) as a B list property- purchase on hold for one year				
2004					
2005	5 Property moved to A-list by BCC				
2005	Phase I Environmental Assessment Conducted by ASCgeosciences for Collier County				
2005	O05 Approved for purchase by the BCC				
2005	005 Developed Interim Management Plan				
2006	2006 BCC approved the Interim Management Plan				
2006	2006 McIntosh Trust property renamed <i>Logan Woods Preserve</i>				
2007	2007 Conducted Initial exotic plant treatment and removal- (grant funded)				
2008	008 Completed Final Management Plan				
2013	Five –year Update to Management Plan				
2019	2019 10- year Update to the Final Management Plan				

According to the Southern Biomes Report dated April 14, 2000, the preserve consists of 1.5 acres of wetland habitats and approximately 4.4 acres of upland habitat. To keep the acreage mentioned in this plan consistent, the total preserve acreage will be referred to at 5.69 acres for the remainder of this plan. Conservation, restoration and natural resource-based recreation as defined by Sec. 54-275 (Ord. No. 02-63, § 5, 12-3-02) are the designated uses of this property. Management activities allowed include those necessary to preserve, restore, secure and maintain this environmentally sensitive land for the benefit of present and future generations. Public use of the site must be consistent with these management goals.

All Land Management Plans must be approved by the Collier County Board of County Commissioners (BCC). When approved, this plan will replace the existing Final Management Plan.

1.1 Conservation Collier: Land Acquisition Program and Management Authority

The Conservation Collier program was originally approved by County voters in November 2002 and subsequently confirmed in the November 2006 ballot referendum. Both voter-approved referendums enable the program to acquire environmentally sensitive conservation lands within Collier County, Florida. Properties must support at least two of the following criteria to qualify for further consideration: rare habitat, aquifer recharge, flood control, water quality protection, and listed species habitat. The Collier County Board of County Commissioners (BCC) appointed a Conservation Collier Land Acquisition Advisory Committee (CCLAAC) to consider any selected or nominated properties that an owner has indicated a willingness to sell. The committee recommends property purchases for final approval by the BCC.

Lands acquired with Conservation Collier funds are titled to "COLLIER COUNTY, a political subdivision of the State of Florida, by and through its Conservation Collier program." The Board of County Commissioners of Collier County established the Conservation Collier program to implement the program and to manage acquired lands. As such, Conservation Collier holds management authority for the Logan Woods Preserve.

1.2 Purpose and Scope of Plan

The purpose of this plan is to provide management direction for Logan Woods Preserve by identifying the goals and objectives necessary to eliminate or minimize any threats to the resources and integrity of the preserve. This text is a working document that establishes the foundation of the ten-year plan by identifying the appropriate management techniques necessary to preserve and/or restore the resource.

This plan will balance resource restoration and protection with natural resource-based recreational and educational uses while looking at restoration needs, listed species protection and maintenance of the site free of invasive, exotic plant and animal species. This plan is divided into sections that incorporate an introduction, descriptions of the natural and cultural resources, projected uses of the property, management issues, and goals and objectives.

1.3 Location of the Logan Woods Preserve

Logan Woods Preserve is located within the urban boundary of Collier County, Florida and consists of two (2) parcels located at the northwest corner of the intersection of Pine Ridge Road and Logan Blvd. It is located one mile east of Interstate-75 in Section 16, Township 49, and Range 26. It is in an Estates zoned area of the County.

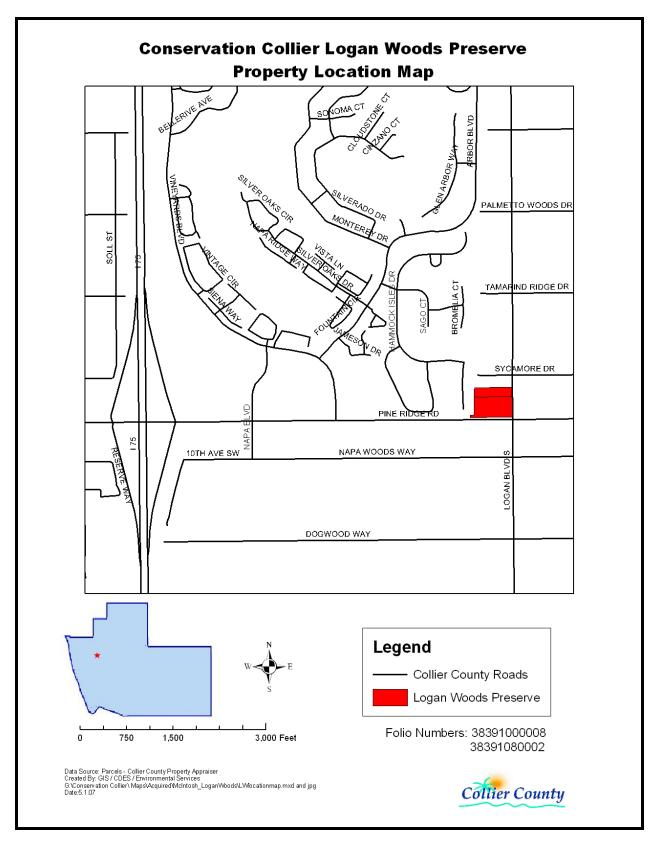


Figure 1. General Location of Logan Woods Preserve

1.4 Regional Significance of the Logan Woods Preserve

To date, approximately 68% (more than 877,000 acres) of Collier County is protected within conservation areas (Figure 2) and managed by private organizations and by local, state and federal agencies. Collier County's Conservation Collier Program manages the 5.69-acre Logan Woods Preserve. Although this preserve is relatively small, it provides green space at a very busy intersection and serves as a neighborhood preserve. Specific information on the uplands found on the Logan Woods Preserve may be found in section 2.3 (Natural Plant Communities) of this document. A general view of the Logan Woods Preserve is provided in Figure 3.

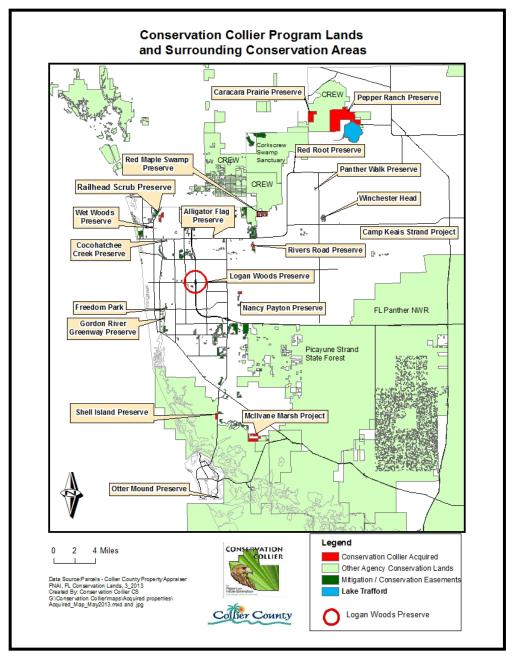


Figure 2: Conservation Collier Preserves and Designated State and Federal Land or Conservation Easements Existing in Collier County, Florida.

Figure 3. General Views of Logan Woods Preserve before and After Extensive Exotic Removal and 2013







1.5 Nearby Public Lands and Designated Water Resources

The closest preserved, natural area to Logan Woods Preserve is the Nancy Payton Preserve - a Conservation Collier Program property approximately three (3) miles to the southeast. Other preserves, in order of increasing distance, are provided in Table 2. Figure 4 shows the locations of these preserves.

Table 2: Public Lands Located near the Logan Woods Preserve			
Name	Distance (miles)	Direction	Туре
Nancy Payton Preserve	3	SE	Conservation Collier
Alligator Flag Preserve	4.2	NW	Conservation Collier
Gordon River Greenway Preserve	5	SW	Conservation Collier
Cocohatchee Creek Preserve	5.4	NW	Conservation Collier
Picayune Strand State Forest	6	SE	State

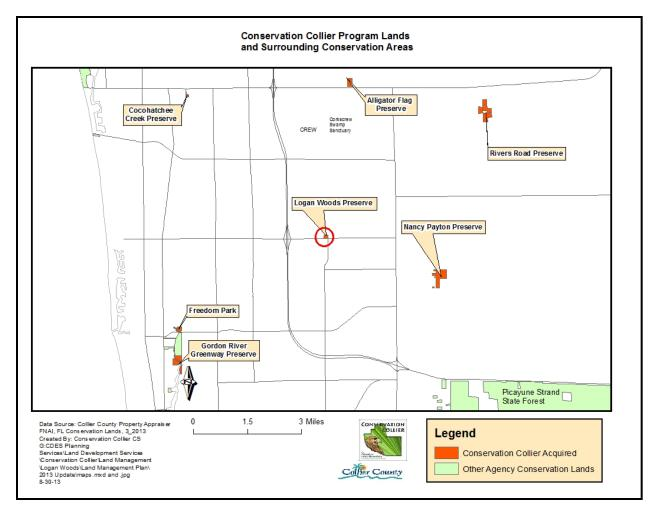


Figure 4. Preserves and Protected Lands in the Vicinity of Logan Woods Preserve

2.0 Natural Resources

2.1 Physiography

Logan Woods Preserve lies within the Floridian section of the Coastal Plain. The Coastal Plain extends from New Jersey to Texas and was formed mainly from sedimentary rocks deposited in marine environments (USGS 2004).

2.1.1 Topography and Geomorphology

The topography of the area is relatively level with a land surface elevation of approximately 13 feet (4 meters) above mean sea level. The property lies within the USGS Topographic Quadrangle Map for Bell Meade NW Florida. Surface water percolates directly into the ground or it collects in natural depressions and man-made ponds on adjacent properties. Surface water appears to be controlled by topography and drainage. Ground water flow in the surficial aquifer system generally mirrors surface topography and would appear to be flowing to the west/southwest in this general area, however surrounding water bodies may have an influence on the ground flow direction (ASGgeosciences 2005). Collier County lies within the southern or Distal Physiographic Zone. The portions of Collier County where the Logan Woods Preserve is located is in the Southwestern

Slope. It is between the Gulf of Mexico and the western edges of the Immokalee Rise and the Big Cypress Spur (Liudahl et al. 1990).

2.1.2 Soils

According to Liudahl et al. (1990), soils mapped at the Logan Woods Preserve are entirely Pineda Fine Sand, Limestone Substratum (See Figure 5). This hydric, nearly level, poorly drained soil is typically found in sloughs and drainage ways. Limestone bedrock is located at a depth of about 55 inches. Natural vegetation includes slash pine, cypress, wax myrtle, and grasses. The permeability of this soil type is slow and the available water capacity is low. Areas underlain with Pineda Fine Sand, Limestone Substratum can be flooded during periods of high rainfall, but typically, the water table is within a depth of 12 inches for 3 to 6 months of the year. The water table can recede to a depth of more than 40 inches during dry times.

2.1.3 Hydrology/Water Management

The hydrology of the site has been altered significantly since the mid 1980's when Pine Ridge Road was constructed. The property was cut off from natural water flows with the construction of the surrounding roads (i.e., Sycamore Drive to the north, Logan Blvd. to the east and Pine.

Ridge Road to the south). There is a drainage ditch to the south of the property that captures the rainwater runoff from Pine Ridge Road and the property; this water flows west into the South Florida Water Management maintained-1-75 canal. There is also an old minor swale/berm that exists on the western side of the property and runs north and south. Water tends to pool up on the western side of the swale during rainy season.

Groundwater levels have gone down during the recent decades due to drainage on a regional scale and water management for development purposes. This trend may be very difficult to control and will continue to reduce the extent of the preserve that floods during the summer months and reduce the period of time the preserve wetlands are flooded during the year.

Figure 5: Soil map of the Logan Woods Preserve



2.2Climate

The Logan Woods Preserve is located in an area of Florida where humid subtropical and tropical savanna climatic patterns overlap, with temperatures moderated by winds from the Gulf of Mexico and the Atlantic Ocean. Sharply delineated wet and dry seasons and average monthly temperatures greater than 64° Fahrenheit characterize a tropical savanna climate. Monthly rainfalls may exceed ten inches during the wet season. On the other hand, humid subtropical climates typically show less extreme rainfall fluctuations between wet and dry seasons and average monthly temperatures is less than 64° Fahrenheit in some months (URS IRC 2006).

The average annual temperature for Collier County is approximately 75° Fahrenheit. The warmest months are usually July and August. The humidity is high during these months but frequent afternoon thunderstorms prevent excessively high temperatures.

Two-thirds of the annual rainfall occurs in the wet season from May to October. Thunderstorms are frequent during the wet season, occurring every two out of three days between June and September. Rainfall records for the area indicate that there is not significant variation in the annual rainfall throughout much of the county; however, large variations often occur during a single year. The hurricane season extends from June through November with peak activity occurring in September and October when ocean temperatures are highest (URS IRC 2006).

2.3 Natural Plant Communities

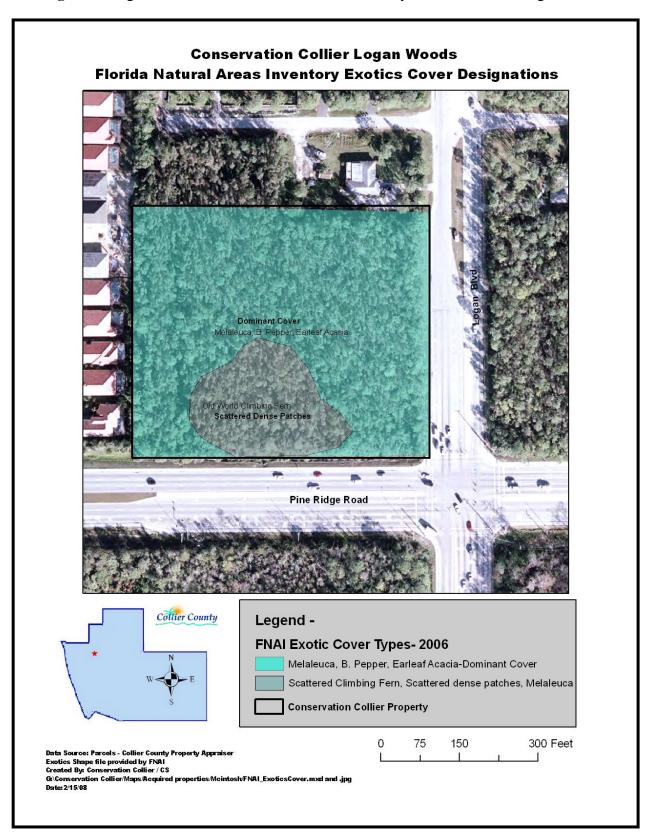
A plant community refers to the suite of plant species that form the natural vegetation of any place. In addition to anthropogenic influences, the combination of factors such as geology, topography, hydrology, underlying soils and climate determine the types of plants found in an area. These plants, in turn determine the animal species that may be found in an area.

The Florida Land Use, Land Cover Classification System (FLUCCS) GIS layer provided by South Florida Water Management District notes only one plant community on the preserve: Upland Hardwood Forests-Melaleuca Infested (FLUCCS code 424; Figure 6). Additionally, the whole site is mapped as having hydric soils (Liudahl et al. 1990). In April 2000, Southern Biomes conducted a site visit and determined that the Logan Woods Preserve consists of approximately 4.4 acres of upland habitat and approximately 1.5 acres of wetland habitat. When Conservation Collier acquired the parcel, approximately 80-90% of the property was infested with melaleuca (Melaleuca quinquinervia). Florida Natural Areas Inventory (FNAI) staff visited this site in 2006; they recorded the amount of exotic cover present and noted the location(s) via a Global Positioning System (GPS) device (Figure 7). Subsequently, melaleuca and other invasive, exotic plant species were removed from the preserve in May 2007. Since that time, with the preserve maintained free of exotic plants, numerous pine seedlings have begun to grow, among other native understory plants, effectively providing some restoration to the historic and natural forest community. However, the large amount of pine seedlings growing reflected the hydrologic isolation of the parcel and if they were permitted to grow, would change the characteristics of the plant community. Therefore, after research and discussion with Florida Division of Forestry personnel, and reviewing program goals for the property, it was determined to remove approximately 2/3 of the seedlings. In June 2013, approximately 1,500 pine seedlings were removed from 3 sections of the preserve, with one section left undisturbed, leaving approximately 500 pine seedlings for regeneration purposes.

Figure 6: Distribution of Main Natural Communities (based on SFWMD FLUCCS Codes) in Logan Woods Preserve Prior to Melaleuca Removal



Figure 7: Logan Woods Florida Natural Areas Inventory Exotics Cover Designations



2.3.1 Uplands: Upland Hardwood Forests

As mentioned in the previous section, Logan Woods Preserve was primarily dominated by invasive, exotic melaleuca trees at the time of acquisition; the native plant community mapped on the preserve is an upland hardwood forest – melaleuca infested. As such, the following section will describe the native species commonly found in this community; section 3.4 and 4.4 of this management plan (Goals for the 10-year period 2008-2018) will discuss methodologies to control/eradicate melaleuca and other problematic, floristic species on the preserve.

Upland hardwood forests in south Florida are also known as upland mixed forests, prairie hammocks, xeric hammocks, hydric hammocks (FNAI & FDNR 1990) and mesic temperate hammocks (USFWS 1999). This plant community is often characterized by hardwood species such as live oak (*Quercus virginiana*) and cabbage palms (*Sabal palmetto*) that form a closed canopy. Other trees found in these communities include temperate species such as water oak (*Quercus nigra*), laurel oak (*Q. laurifolia*), hackberry (*Celtis laevigata*) and red maple (*Acer rubrum*). The high amounts of shade and leaf litter provided by the canopy keeps the soils relatively moist. Consequently, the mid-stories and groundcovers are species-poor. The frequency of epiphytes is usually higher than other herbaceous plants (USFWS 1999).

The closed canopy and abundant hardwood mast provided by this plant community attracts a number of wildlife species seeking food, cover, roosting, and nesting sites. Additionally, these areas are ideal stopover areas for migratory passerines. Since these communities occur on relatively well-drained sites, they are also attractive for human habitation and recreational uses. These anthropogenic uses have increased the number of invasive plant and animal species in these areas and have resulted in degraded hardwood forests throughout the state (USFWS 1999).

The Logan Woods Preserve is mapped as an upland hardwood forest – melaleuca infested, however, this is **inconsistent** with what is currently present on site. Conservation Collier Staff have consistently observed a cypress – pine - cabbage Palm-melaleuca infested community during site visits. Therefore, a description of the latter plant community is provided in the following section.

2.3.2 Uplands: Cypress - Pine - Cabbage Palm

As the name suggests, the cypress- pine-cabbage palm community is composed of a mixture of Cypress, Pine and Cabbage Palm Canopy trees – none of which are dominate. This community is often the transition zone between moist upland and hydric sites. As such, some of the flora and fauna associated with moist upland and hydric sites are found in this type of community.

In 2003, Conservation Collier Staff noted that the existing native canopy consists of cypress (*Taxodium distichum*) and slash pine (*Pinus elliottii var. densa*). Native, midstory species include cabbage palm (*Sabal Palmetto*), myrsine (*Myrsine floridana*), willow (*Salix sp.*), and buckthorn (*Bumelia sp.*). Native groundcover include swamp fern (*Blechnum serulatum*), giant hatpins (*Eriocaulaceae* sp.), yellow-eyed grass (*Xyris caroliniana*), various wetland grasses and forbs.

2.4 Native Plant and Animal Species

Indigenous or native species are those whose natural ranges included Florida at the time of European contact (circa 1500 AD). Additionally, species that have naturally expanded or changed their ranges to include Florida are considered native. Florida represents a relatively broad geographic range; some species, which may be native to the northern part of the state, may not be native to the southern part and vice versa. Similarly, species exist that are native to coastal areas but not to inland areas and vice versa. Therefore, for the purposes of this management plan, species deemed native are those that are not only indigenous to Florida, but also to Collier County. These species will be discussed in the following sections.

2.4.1 Plant Species

At creation of the preserve, Conservation Collier staff identified 60 plant species at the preserve (Appendix 2). Of these 60 species, 48 (80%) were native to the site and 12 (20%) were invasive exotic. The Florida Exotic Pest Plant Council listed all twelve exotic species. After 14 years of management, less than 5% of exotic species remain.

2.4.2 Animal Species

Little is recorded for actual occurrences of animals at the preserve. Occurrences of fauna at the preserve are based on direct visual and aural observations by staff during site visits of animals or evidence of activity such as spoor, scat, or burrows, and from the site information available in documents such as

- the site's initial criteria screening report;
- the property's interim and current management plan;
- anecdotal information from persons with knowledge of the site.

Mammal species known to occur or individuals and/or evidence of activity directly observed within the preserve include: Virginia opossum (*Didelphis virginiana*), nine-banded armadillo (*Dasypus novemcinctus*), marsh rabbit (*Sylvilagus palustris*), and raccoon (*Procyon lotor*).

Reptile and amphibian species observed at the preserve include: the brown anole (*Anolis sagrei*), and the southern black racer (*Coluber constrictor priapus*), Southern leopard frog (Lithobates sphenocephalus), and the exotic brown basilisk (*Basiliscus vittatus*). Invertebrates observed include the following butterfly species: the gulf fritillary (*Agraulis vanillae*), the zebra longwing (*Heliconius charitonius*), white peacock butterfly (*Anartia jatrophae*) and the cloudless sulphur (*Phoebis sennae*).

Staff has observed several bird species to be perching, foraging, or exhibiting nesting behavior at the preserve (Table 3).

The Florida Breeding Bird Atlas lists 49 bird species that have been recorded as confirmed, probable, or possible breeding in the vicinity of the site (in the Belle Meade NW USGS quadrangle) (Table 4). The Breeding Bird Atlas documents breeding distributions of all bird species in Florida between 1986 and 1991. Some of these species may breed at the Logan Woods Preserve.

Source: Florida Breeding Bird Atlas, www.wildflorida.org/bba

Table 4: Breeding Bird Species Recorded in the Belle Meade NW Quadrangle Encompassing the Logan Woods Preserve (* = non-indigenous)				
Common Name	Scientific Name	Common Name	Scientific Name	
Green Heron	Butorides striatus	Northern Flicker	Colaptes auratus	
Wood Duck	Aix sponsa	Pileated Woodpecker	Dryocopus pileatus	
Mottled Duck	Anas fulvigula	Great Crested Flycatcher	Myiarchus crinitus	
Swallow-tailed Kite	Elanoides forficatus	Loggerhead Shrike	Lanius ludovicianus	
Bald Eagle	Haliaeetus leucocephalus	White-eyed Vireo	Vireo griseus	
Red-shouldered Hawk	Buteo lineatus	Blue Jay	Cyanocitta cristata	
Red-tailed Hawk	Buteo jamaicensis	American Crow	Corvus brachyrhynchos	
Northern Bobwhite	Colinus virginianus	Fish Crow	Corvus ossifragus	
Common Moorhen	Gallinula chloropus	Purple Martin	Progne subis	
Killdeer	Charadrius vociferus	Tufted Titmouse	Parus bicolor	
Least Tern	Sterna antillarum	Brown-headed Nuthatch	Sitta pusilla	
Mourning Dove	Zenaida macroura	Carolina Wren	Thryothorus ludovicianus	
Common ground dove	Columbina passerina	Eastern Bluebird	Sialia sialis	
Eastern Screech-Owl	Otus asio	Northern Mockingbird	Mimus polyglottos	
Great Horned Owl	Bubo virginianus	Brown Thrasher	Toxostoma rufum	
Burrowing Owl	Athene cunicularia	*European Starling	Sturnus vulgaris	
Barred Owl	Strix varia	Pine Warbler	Dendroica pinus	
Common Nighthawk	Chordeiles minor	Eastern Towhee	Pipilo erythrophthalmus	
Chuck-will's-widow	Caprimulgus carolinensis	Northern Cardinal	Cardinalis cardinalis	
Chimney Swift	Chaetura pelagica	Red-winged Blackbird	Agelaius phoeniceus	
Ruby-throated Hummingbird	Archilochus colubris	Eastern Meadowlark	Sturnella magna	
Red-headed	Melanerpes	Common Grackle	Quiscalus quiscula	
Woodpecker	erythrocephalus	Common Grackic	Zameana quinemu	
Red-bellied Woodpecker	Melanerpes carolinus	Boat-tailed Grackle	Quiscalus major	
Downy Woodpecker	Picoides pubescens	*House Sparrow	Passer domesticus	
Red-cockaded Woodpecker	Picoides borealis	-		

2.5 Listed Species

Indigenous species that have been recognized to be vulnerable to extinction to varying degrees are called listed species. The Florida Fish and Wildlife Conservation Commission and the Florida Department of Agriculture and Consumer Services produce official lists of rare and endangered species at the state level; the United States Fish and Wildlife Service and the National Marine Fisheries Service produce official lists of rare and endangered at the federal level. FNAI produces a list of rare and endangered species, and maintains a database of occurrences of these species in Florida. The Institute for Regional Conservation (IRC) also ranks native plant species by conservation status in the 10-county area of South Florida. The following subsections (2.5.1 and 2.5.2) discuss the listed, rare and protected plant and animal species found within and close to the Logan Woods Preserve.

Table 3: Bird Species Recorded at the Logan Woods Preserve				
Common Name	Scientific Name	Common Name	Scientific Name	
Pileated Woodpecker	Dryocopus pileatus	Blue Jay	Cyanocitta cristata	
Red-shouldered Hawk	Buteo lineatus	Blue-gray Gnatcatcher	Polioptila caerulea	
Black Vulture	Coragyps atratus	Yellow-rumped Warbler	Dendroica coronata	
Mourning Dove	Zenaidura macroura	Palm Warbler	Dendroica palmarum	
Red-bellied Woodpecker	Melanerpes carolinus	Northern Cardinal	Cardinalis cardinalis	
Gray Catbird	Dumetella carolinensis	Common ground dove	Columbina passerina	
Northern Mockingbird	Mimus polyglottos			

2.5.1 Listed Plant Species

There are four (4) listed plant species at Logan Woods Preserve that are listed by the Florida Department of Agriculture and Consumer Services (FDACS), three (3) are Endangered and one (1) is Threatened (Table 5). A brief description of these species and their status is included in the following paragraphs.

Table 5: Listed Plant Species Detected at the Logan Woods Preserve				
Scientific Name	Common Name(s)	State Status		
Tillandsia balbisiana	reflexed wild-pine, northern needleleaf	T		
Tillandsia fasciculata var. densispica	stiff-leaved wild-pine, cardinal airplant	Е		
Tillandsia pruinosa	fuzzywuzzy airplant	Е		
Eugenia rhombea	red stopper	Е		

E: Endangered, T: Threatened,

The Cardinal Airplant, also known as the Common Wild Pine or Stiff-leaved Wild Pine

(Tillandsia fasciculata), is an epiphytic bromeliad recognized by many common names and is listed as an endangered plant by the State of Florida. Wunderlin and Hansen reported this species in 24 counties throughout Florida as of 2004 (Wunderlin & Hansen 2004). Like most of the other bromeliads in Florida, this species is often referred to as a "tank" bromeliad because the leaf axils and central stems form a "tank" or reservoir at the base of the plant. These reservoirs capture and hold water, dead and decaying plant matter (leaves, seeds twigs, etc.), and dead and drowning

non-aquatic insects; these trapped items provide nutrients for the plant (Larson et al. 2006).



Cardinal Airplant (Tillandsia fasciculata) Photo by Christal Segura



Reflexed Wild Pine Photo by Melissa E. Abdo Courtesy of the Institute for Regional Conservation

The Reflexed wild pine (*Tillandsia balbisiana*) is also a common epiphyte in South Florida. This species prefers moist forests and swamps and is state listed as threatened.

The Fuzzywuzzy airplant (*Tillandsia pruinosa*) is listed as an endangered plant by the State of Florida. Collier County is the only county within the state where this species has been confirmed to exist (Wunderlin & Hansen 2004). The epiphyte is less than 6 inches tall and is usually solitary. This air plant is generally found in isolated habitats.

Even though the three *Tillandsia* species listed above are common in the State, they are listed due to illegal collecting and the destruction of the habitats in which they are found. Infestation by the introduced Mexican bromeliad weevil (*Metamasius callizona*) has been implicated in the decline of many epiphytic

air plant populations around the state. Currently there are no control measures in place however, close research and monitoring is taking place.

FNAI maintains a database of occurrences of rare, threatened, and endangered species in Florida. These element occurrence data are built into biodiversity matrices. Each matrix encompasses one (1) square mile and includes all species and natural communities tracked by FNAI, including all federal listed species. The Logan Woods Preserve site is located within FNAI's Biodiversity Matrix Unit 40541. Appendix 3 provides the official FNAI Managed Area Tracking Record and Element Occurrence Summary as well as the Biodiversity Matrix Report. Global and state rankings are provided for each species as well as their federal and state status. There were no plant species listed as "likely" to occur on site (rare species likely to occur in this matrix based on suitable habitat and/or known occurrences in the vicinity). None of the plant species reported by FNAI as "potential" listed species have been detected within the Preserve. Six (6) plant species were reported within this Biodiversity Matrix as "potential" occurrences (site lies within the known or predicted range of species) including the nodding pinweed (*Lechea cernua*) and the celestial lily (*Nemastylis floridana*).

2.5.2 Listed Animal Species

No listed wildlife species have been observed onsite or immediately adjacent to the site. However, within FNAI's Biodiversity Matrix 40541, in which the preserve lies, the wood stork (*Mycteria americana*) was recorded as "likely" to occur (rare species likely to occur in this matrix based on suitable habitat and/or known occurrences in the vicinity). Eleven (11) species were reported within FNAI's Biodiversity Matrix as potential occurrences (site lies within the known or predicted range of species) however, none of these species have been detected on site. These include the Eastern indigo snake (*Drymarchon couperi*), the gopher frog (*Rana capito*), the gopher tortoise (*Gopherus polyphemus*), the red-cockaded woodpecker (*Picoides borealis*), and the Florida bonneted bat (*Eumpos floridanus*) (See Appendix 3).

2.6 Invasive Non-native and Problem Species

In an ecological context, an invasive species is one that is aggressive in growth and expansion of range and tends dominate others; its establishment and dominance can cause widespread harm to an ecological system by altering the species composition, susceptibility to fire and hydrology of an area. Non-indigenous (a.k.a. non-native species, exotic species) species are those that have been purposefully or accidentally introduced to an area outside their normal range. The characteristics of some of these species (high rate of growth/reproduction, no natural predators, easily dispersed, able to out-compete native species) make them invasive. While some native species may become invasive, the establishment and dominance of non-native species is of particular concern.

The Florida Exotic Pest Plant Council (FLEPPC) maintains a list of exotic plants that have been documented to (1) have adverse effects on Florida's biodiversity and plant communities, (2) cause habitat losses due to infestations and (3) impact endangered species via habitat loss and alteration.

Although Florida does not have an official exotic, invasive animal species list, at least 400 exotic fish and wildlife animal species have been reported in Florida, and approximately 125 species are established. While only three invasive, non-indigenous animal species have been documented within the Preserve, other species also have a potential to occur in Logan Woods and will be discussed in section 2.6.2.

2.6.1 Invasive and Problem Plant Species

To date, twelve (12) introduced plant species have been found at the Logan Woods Preserve accounting for 23% of the plant species recorded there. Eight (9) of the exotic, invasive species are considered Category I species by FLEPPC and two (3) are listed as Category II (Table 6). FLEPPC defines Category I plants as those that alter native plant communities by displacing native species, change community structures or ecological functions, or hybridize with natives. Category II plants have increased in abundance or frequency but have not yet altered Florida plant communities to the extent shown by Category I species. These definitions do not rely on the economic severity or geographic range of the problem, but on the documented ecological damage caused (FLEPPC 2007).

The most problematic exotic, invasive plant species at Logan Woods Preserve was melaleuca. Old world climbing fern (*Lygodium microphyllum*) was also found to be spreading throughout southern portion of the preserve. Other invasive species listed in table 6 were found throughout the preserve.

In May 2007, all exotic, invasive species received initial treatment. The majority of the removal project was funded by the DEP Bureau of Invasive Plant Management. Since then, maintenance continues to ensure that the site remains free of exotics. The details of the project will be summarized in Section 3.4 and 4.4, of this document.

Table 6: Invasive Plant Species at Logan Woods Preserve				
Scientific Name	Common Name(s)	FLEPPC Category		
Acacia auriculiformis	earleaf acacia	I		
Cupaniopsis anacardioides	carrotwood	I		
Dioscorea bulbifera	air-potato	I		
Lygodium microphyllum	old world climbing fern	I		
Melaleuca quinquenervia	melaleuca, punk tree, paper bark	I		
Phoenix reclinata	senegal date palm	II		
Rhodomyrtus tomentosa	downy rose myrtle	I		
Rhynchelytrum repens	rose natal grass	I		
Schinus terebinthifolius	Brazilian pepper	I		
Syzygium cumini	java Plum, Jambolan	I		
Tradescantia spathacea	oyster Plant	II		
Urena lobata	caesar's weed	II		

Under certain conditions, especially following soil disturbance or drainage, some native plant species can become invasive. Currently, there are no native plant species at Logan Woods Preserve that represent a management problem. However, close monitoring will be done each year to ensure that cabbage palm trees (*Sabal palmetto*) and muscadine grape vine (*Vitis rotundifolia*) do not start to become problematic. If this occurs, steps will be taken to contain these invasive species such as cutting back or treating vines and reducing the numbers of the cabbage palm seedlings.

2.6.2 Invasive and Problem Animal Species

Three (3) non-indigenous, invasive animal species have been documented on the Preserve: the red imported fire ant (*Solenopsis invicta*) the brown anole (*Anolis sagrei*), and the brown basilisk (Basiliscus vittatus). Based on the natural communities found within the preserve, its proximity to residential areas and its general geographic location, several more species (native and non-

native) have the potential to impact the Logan Woods Preserve to varying degrees. Brief descriptions of documented and undocumented but potentially problematic species are provided in the following paragraphs.

Red imported fire ant (*Solenopsis invicta*): documented within the Logan Woods Preserve

These social insects were introduced into the U.S. from Brazil into either Mobile, Alabama or Pensacola, Florida between 1933 and 1945 (Collins & Scheffrahn 2005) and have been detected in the Logan Woods Preserve. Red imported fire ants (RIFA) have been documented to cause harm to humans and wildlife as well as



Solenopsis invicta, an invasive, nonindigenous arthropod documented within the Logan Woods Preserve. Photo courtesy of the USDA.

economic harm (Stimac & Alves 1994; Collins & Scheffrahn 2005; Willcox & Giuliano, 2006). RIFAs are omnivorous, but they prefer insects as their primary food source (Willcox & Guiliano 2006). RIFAs have a number of impacts on wildlife. They have eliminated many areas of native

ant populations through competition and predation and have eradicated food sources utilized by some wildlife species. Ground-nesting wildlife is especially susceptible to RIFAs. Within the Logan Woods Preserve, RIFAs have the potential to affect ground-nesting birds; small mammals; reptiles such as gopher tortoise, native lizard and snake species, and native invertebrates (Willcox & Giuliano 2006). Additionally, members of the public that come into contact with RIFAs may be harmed if stung. Many people have anaphylactic reactions to the toxins released from RIFA stings.



Anolis sagrei, an invasive, exotic reptile documented in the Logan Woods Preserve. Photo courtesy of the USGS.

Brown Anole (*Anolis sagrei*): documented within the Logan Woods Preserve

Also known as the Cuban anole, the brown anole is native to Cuba, the Bahamas, and neighboring islands (Schwartz & Henderson 1991). Like other anoles from the islands, this species is a small, tropical, diurnal, arboreal, territorial, and insectivorous lizard (Campbell 2001). The brown anole was first documented in the Florida Keys in the late 1800s (Lee 1985) and has since spread throughout Florida, into Georgia and into two other southeastern

states (Campbell 1996). The brown anole is a habitat generalist and generally prefers the fairly open areas of disturbed sites; in Florida; it feeds on

of disturbed sites; in Florida; it feeds on a wide variety of insects, amphipods, and isopods. Brown anoles also prey on other small vertebrates including the hatchlings of the native green anole (*Anolis carolinensiis*; Campbell 2000). Campbell (2000) showed that, in the absence of the exotic brown anoles, native green anoles occupy perches from ground to the canopy of vegetation. However, in the presence of the exotic anole, native anoles move higher in trees, occupying only the trunk and crown of trees. Dietary overlap is high between both species, but the overall affects of the



Anolis carolinensiis, an indigenous reptile documented in the Logan Woods Preserve. Photo courtesy of the USGS.



brown anole on the green anole are still undetermined.

Osteopilus septentrionalis, an invasive, exotic reptile that has the potential to occur at the Logan Woods Preserve. Photo courtesy of the USGS.

Cuban tree frog (Osteopilus septentrionalis): undocumented within the Logan Woods Preserve

Like the Cuban anole, the Cuban tree frog is native to Cuba, the Bahamas, and neighboring islands. The first Cuban tree frogs probably arrived in the Florida Keys as stowaways in shipping crates originating from the Caribbean in the 1920's. Today, they have established breeding populations as far north as Cedar Key on Florida's Gulf Coast, Jacksonville on the Atlantic Coast, and Gainesville in north-central Florida. These hylids are the largest tree frog found in Florida and because of their ability to invade natural areas and prey on native invertebrates and small vertebrates (including native tree frogs) they are considered an invasive

species. Cuban tree frogs thrive in residential and natural areas such as pine forests, hardwood hammocks, and swamps. In residential settings, they are most commonly found on and around homes and buildings, and in gardens and landscape plants. They are known to get into transformer boxes and electrical switches causing power outages (Johnson 2007). Due to the natural communities that are found within the Logan Woods Preserve and its proximity to residential areas, this species has the potential of occurring in the preserve.

Giant Marine Toad or Cane Toad (Bufo marinus): undocumented within the Preserve

The cane toad is a tropical species native to the Amazon basin in South America, and its range extends through Central America to extreme southern Texas along the Rio Grande River. They are used as a control agent for insects that damage sugarcane and consequently, are one of the most introduced amphibian species in the world. In 1936, an attempt was made to introduce this species



Bufo marinus, an invasive, exotic amphibian that has the potential to occur at the Logan Woods Preserve. Photo courtesy of the USGS.

into Palm Beach County, FL. This attempt to introduce the exotic species failed as did two subsequent efforts. Ironically, in 1955, an accidental release by an importer at the Miami International Airport in Miami-Dade County, FL proved successful. They have since been deemed an invasive species in Florida and are currently found in urban areas of south and central Florida, and are rapidly expanding northward (Brandt & Mazziotti 2005). Many of this species' characteristics enable it to do well in south Florida. Beetles, bees, ants, winged termites, crickets and bugs are a large part of the diet of the adult marine toad. Additionally, they will consume arthropods, mollusks, small vertebrates, plant matter, pet food,

carrion, household scraps, marine snails, smaller toads and native frogs, small snakes, and even small mammals. Marine toads are prolific breeders and females can lay tens of thousands of eggs in a single breeding season. They prefer forested areas with semi permanent water nearby (Churchill 2003). Due to the natural communities that are found within the Logan Woods Preserve and its proximity to residential areas, this species has the potential of occurring within the preserve. Adjoining residents of the preserve should be encouraged to keep pet food and water containers indoors or empty at night.

Feral domestic cat (Felis catus): undocumented within the Logan Woods Preserve

Domestic cats originated from an ancestral wild species, the European and African wildcat (*Felis silvestris*). Humans facilitated the global distribution of cats due to their highly efficient predatory skills. Egyptians took cats with them on shipping vessels to keep rodent populations down, and they likely introduced domestic cats to Europe. Subsequently the expansion of the Roman Empire and European missionary missions facilitated the spread of domestic cats into Asia and beyond (Masterson 2007). Today, the impact of feral cats on wildlife is difficult to quantify; however, literature (FFWCC 2001; Karim 2007; Masterson 2007) strongly indicates that they are a significant factor in the mortality of small mammals, birds (including migratory birds), reptiles, and amphibians in Florida. Because free-ranging cats often receive food from

humans, they may reach abnormally high numbers. An increase in the population of feral cats may lead to increased predation rates on native wildlife. While no cats have yet been observed on the Logan Woods Preserve, there exists a high probability of their future presence on the preserve due to the proximity of Logan Woods to human residential areas. Adjoining residents of the preserve should be encouraged to keep their cats indoors and staff should monitor the preserve for the presence of feral cats.

3.0 Previous and Current Use of the Preserve; Adjacent Land Uses


3.1 Previous and Current Use

Aerial photography taken in 1940, 1962, 1985, 1994 and recent physical visits to the site show that development has never occurred on the site. These aerial photographs are available in the public records at the Collier County Property Appraisers Office, online from the State University System of Florida website, and at the USDA Natural Resources Conservation Service Office located in Immokalee, FL. A 1962 aerial is shown in Figure 8 to display what the area looked like prior to major development. A Phase I Environmental Site Assessment was conducted on the site by ASCgeosciences dated August 2005, before the property was purchased by the Conservation Collier Program. This report, available as County public record, both confirmed the above comments and revealed that no evidence of recognized adverse environmental conditions exist on the property.

In 2007, prior to initial exotic removal, County staff discovered (15) 5-gallon barrels of used motor oil and other miscellaneous debris on the property, just over the northern property line. The Pollution Control Department was notified and an investigation took place. Since then the barrels were removed, all contaminated soil was removed by County staff and the oil and debris was disposed of properly by the adjacent land owners at their expense.

3.2 Cultural, Historical and Archeological Resource Protection

The Logan Woods Preserve is not within an area of historical and archaeological probability, and no historical or archaeological sites appear to be present on the property. The County will notify the Division of Historical Resources immediately if evidence is found to suggest any archaeological or historic resources are discovered. If such resources are identified on-site, staff shall cordon off the area, and a professional survey and assessment shall be instituted. The archaeologist shall prepare a report outlining results of the assessments and issue recommendations to County staff about management of any sites discovered, per provisions of the Land Development Code Section 2.2.25. This report shall be sent to the Division of Historical Resources. The County shall cooperate fully with direction from the Division of Historical Resources on the protection and management of archaeological and historical resources. The management of these resources will comply with the provisions of Chapter 267, Florida Statutes, specifically Sections 267.061 2 (a) and (b).



1962 Aerial-

The land appears lightly wooded with no surrounding development. Agriculture activity exists to the north.

(shape of Logan Woods Preserve property placed on aerial image by County staff and is only an estimate of location and size)

Figure 8: 1962 Historical Aerial Photograph courtesy of the State of Florida University System of Florida website

3.3 Current Adjacent Land Uses

The Logan Woods Preserve property is currently surrounded by development. To the north is a single family home located on an Estates zoned lot. The western half of this private parcel is not developed; Sycamore Drive is located to the north of this private property.

To the west of the Logan Woods Preserve is a gated community called the Vineyards. Pine Ridge Road is immediately adjacent to the south of the preserve and Logan Blvd. is immediately adjacent to the east. Across these main roads are additional estates zoned properties of which some remain undeveloped (Figure 9).



Figure 9: Areas Contiguous to the Logan Woods Preserve

3.4 Major Accomplishments During Previous Years

Since the acquisition of the Logan Woods Preserve in August 2005, key accomplishments have The program received a grant award from the Department of been achieved (Table 7). Environmental Protection's (DEP) Bureau of Invasive Plant Management (BIPM) for the removal of the invasive, exotics on the property. Since the melaleuca was so dense, DEP agreed the most efficient way to eradicate the species was by mechanical means. Staff utilized a State approved contractor to mobilize a piece of machinery, called a Brontosaurus. This large, tracked excavator with a long arm attached to a mowing head, mowed the dense stands of melaleuca down to the ground resulting in fine pieces of mulch. In the ecologically sensitive areas that line Logan Woods Blvd. and Pine Ridge Road, an additional contractor was used by the County to remove exotics by hand. Care was taken to preserve as much of the native vegetation as possible. DEP paid a total of \$38,000 for the mechanical removal portion and the County paid \$9,200 for the hand removal. All of the melaleuca trees were successfully mowed and the mulch was spread out throughout the property (See Figure 3). Herbicide re-treatments have occurred every four months since the initial event to treat any new seedling growth and will continue every six months until all exotic plants are in maintenance condition. As of 2013, the property is in maintenance condition regarding exotics. Hand pulling will be used on specific exotic species to avoid over use of herbicides. Very few exotic seedlings have been growing back; this may be a result of the mulch layer left, however,

many native plants have recovered in great numbers such as slash pine, swamp ferns, cabbage palms, and beautyberry.

Conservation Collier Staff also coordinated with the USDA TAME Melaleuca Program (The Areawide Management and Evaluation of Melaleuca through the United States Department of Agriculture and the University of Florida Extension Service) to fund the exotic removal on the undeveloped portion of the adjacent private lot, which was also heavily infested with melaleuca (Figure 10). Staff received permission from the neighboring property owner to conduct the project on his property. The project took place simultaneously with the removal on the adjoining Logan Woods Preserve. County staff received bids from County and State approved contractors, obtained agency permits and facilitated the project on behalf of TAME. The contractors removed a portion of melaleuca by mechanical means, killed a portion in place and removed the remainder by hand. Two different herbicide treatment methods were used for public demonstration including cut stump treatment and frill and girdle treatment. Some debris was completely removed from the site, some was mulched and left around the perimeter and the remainder was stacked in log cabin style piles on site for demonstration. A public event was held on August 25, 2007 to educate the neighbors and other members of the public about the need for exotic removal/ eradication and about the different methods that can be used. In addition to providing an educational demonstration of melaleuca removal on the adjoining privately owned parcel, the project eliminated the melaleuca seed source from the adjacent property. TAME funded a total of \$11,570 and the County paid \$275 for the TAME event permits. All of the melaleuca on the private lot were successfully eradicated. One follow-up treatment was conducted by a contractor following the initial treatment at no cost.

Table 7: Major Accomplishments Since the Acquisition of		
the Logan Woods Preserve		
Accomplishment	Year(s)	
Acquired grant from the Bureau of Invasive Plant Management (BIPM)(FDEP)	2007	
for the initial removal and treatment of invasive, exotic plant species		
Removed and treated the invasive exotic plants species from site-	2007	
(implemented the BIPM Grant)		
Removed and treated invasive, exotic Melaleuca trees from adjacent, privately	2007	
owned property with funds from the USDA's TAME Project	2007	
Fence was installed along the northern property line	2008	

In January 2008, a fence was installed along the northern property line. A six-foot high, wooden privacy fence was built along the eastern half of the northern boundary and a field fence was installed along the western half. This privacy fence provided a definite boundary between the preserve and the developed portion of the neighboring property. This will cut down on potential encroachments and dumping, and will provide the preserve guests and the neighbors privacy and security. The field fence was chosen for the western half of the boundary to cut down on cost and to allow wildlife to move under and through the contiguous wooded areas.



Six-foot high, wood privacy fence along the eastern half of the northern boundary of the Logan Woods Preserve. Photo by Christal Segura



Field Fence along the western half of the northern boundary of the Logan Woods Preserve (looking east from the adjacent property). Photo by Christal Segura

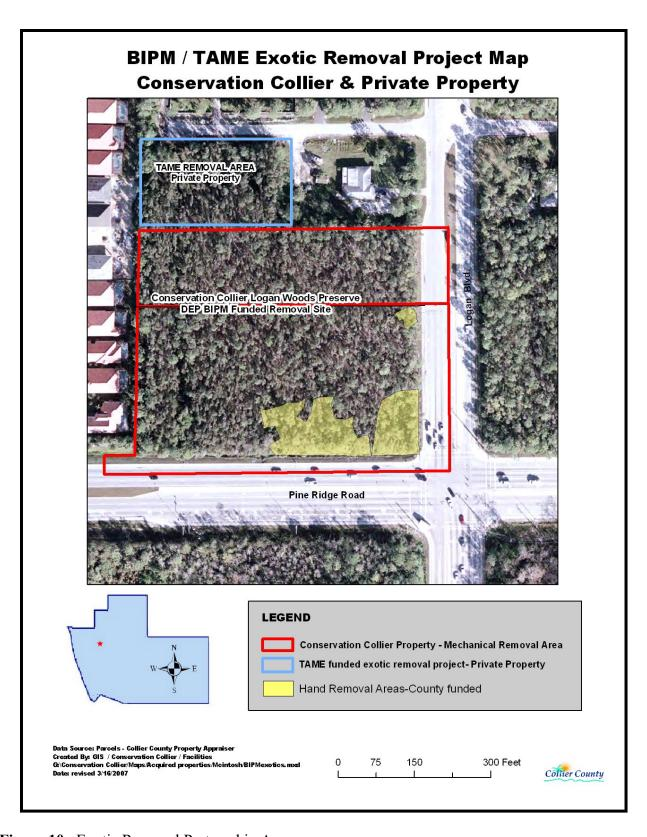


Figure 10. Exotic Removal Partnership Areas

4.0 Future Use of the Logan Woods Preserve Including Management Issues, Goals and Objectives

This section describes the main management issues, goals, and objectives for Logan Woods Preserve as well as the overall management framework. Central to the management of the preserve is the mission of the Conservation Collier Program, and the goals and objectives set forth in this management plan.

4.1 Management Plan Framework

Each property purchased by Conservation Collier shall have its own management plan. At the time the property was purchased, the Conservation Collier Ordinance required that an "Interim" Management Plan be developed within 60 days of closing. Interim plans include basic items such as removal of invasive exotics and trash, establishing site security, developing management partnerships and planning for public access. The interim plan for this site was officially approved in January 2006. The ordinance then requires a "Final" management plan be developed in two years. Subsequently, the property management plan must be updated every five years. Final management plans, however, are considered living documents and can be updated at any time. All management plans are first reviewed by the Lands Evaluation and Management Subcommittee and must be approved by both the CCLAAC and the Board of County Commissioners.

4.1.1 Preserve Manager: Contact Information

The Site Manager for Logan Woods Preserve will be a designated Collier County Environmental Specialist who may be contacted through electronic mail: ConservationCollier@Colliergov.net.

4.2 Planned Uses and Assessment of their Impacts

Future planned use will be consistent with the primary goals of conservation, preservation, restoration and maintenance of the resource. Official public use of the site began in October 2009, when the created trail was opened to the public. Details of planned uses for the Logan Woods Preserve and an assessment of their potential impacts are provided in the following sections.

4.2.1 Identification of Public Uses Consistent with Preservation, Restoration, and Conservation of the Resources

The Conservation Collier Ordinance 2002-63 constrains the use of this property to "primary objectives of managing and preserving natural resource values and providing appropriate natural resource-based recreational & educational opportunities." Natural resource-based recreation shall mean all forms of uses, which are consistent with the goals of this program, and are compatible with the specific parcel. Such uses (as possible on specific preserve lands) may include, but are not limited to: hiking, nature photography, bird watching, kayaking, canoeing, swimming, hunting and fishing (Ord. No. 02-63, § 5, 12-3-02). Additionally, no dumping, use of unauthorized vehicles, or removal or destruction of natural or historical/archaeological resources will be permitted within the preserve. The goal is to allow limited, non-destructive public access to native

plant communities and animal species. Collier County Ordinance 2011-38 governs use of this preserve.

Of the uses listed above, the following are appropriate for this particular site: hiking, picnicking, nature photography, and bird watching.

In addition, there are no existing concessions, or leases at the Logan Woods Preserve. The County's Transportation Department owns a Right of Way (ROW) easement on the eastern and southern portions of the preserve totaling 1.80 acres, leaving a total of 5.69 acres for conservation. In accordance with the management goals of the preserve, no additional future easements, concessions, or leases are appropriate in association with this site, other than conservation related easements.

4.3 Desired Future Conditions

This section includes a description of the proposed future conditions for the site's natural areas. Management techniques to achieve these conditions are outlined in section 4.4.

Conservation Collier staff have noted a significant change in the hydrology of the preserve since its nomination to the program in 2003. Currently, the western and northern areas of Collier County are in a severe drought status, while the rest of Collier County remains in a moderate drought status (NOAA/NWS 2008). While these drought conditions remain, the succession of the plant community is difficult to predict. However, after managers complete recommended management actions, Logan Woods Preserve will *likely* consist of a Cypress-Pine-Cabbage Palm Community. With the exception of a mulched trail, the site will stay naturally vegetated with appropriate native flora that will provide suitable cover for a variety of wildlife species.

❖ Cypress- Pine-Cabbage Palm Community will be comprised of native canopy species such as: cypress, slash pine, cabbage palm, and bay. Native midstory species will include: myrsine, willow, buckthorn, marlberry, wild coffee, saw palmetto, beautyberry, buttonbush, salt bush (Baccharis halimifolia) golden polypody and dahoon holly. The understory will be comprised of swamp fern, giant hatpins, yellow-eyed grass, fringed yellow-eyed grass (Xyris fimbriata), Southern dewberry (Rubus trivialis), catbriair (Smilax sp.), chain fern, spider-lily, , muscadine, Virginia creeper, a wide variety of grasses (Agrostis, Andropogon, Aristida, Dichanthelium, Eragrostis, and Panicum spp., etc.), and composites (Aster, Chrysopsis, Emilia, Eupatorium, Liatris, and Solidago spp., etc.). A current list of plants identified within the preserve may be found in Appendix 2.

4.4 Goals for the 10-year period 2008-2018

A set of goals and objectives for Logan Woods Preserve were developed in conjunction with the drafting of this Management Plan. The goals and objectives in this plan are tailored specifically for Logan Woods Preserve based on the purposes for which the lands were acquired, the condition of the resources present, and the management issues for the property. On-site managers should be familiar with this entire Management Plan. Goals and objectives from the interim management plan for the Logan Woods Preserve were reviewed to determine whether they should be included in this plan. The goals and objectives presented here reflect programmatic goals and ideas of Conservation Collier personnel in charge of managing and protecting the area. These goals shall

not be modified, but specific application of management techniques may take into consideration input by user groups and other stakeholders from outside the program, accommodating user needs and desires where practicable and where overarching management goals are not violated.

Management issues are discussed below in separate sections. Within each section, approaches for dealing with these issues are described. The ability to implement the specific goals and objectives identified in this plan is dependent upon the availability of funding resources. The following goals have been identified for Logan Woods Preserve:

- Goal 1: Eliminate or significantly reduce human impacts to indigenous flora and fauna
- Goal 2: Maintain a longterm vegetation/wildlife monitoring program
- Goal 3: Remove or control populations of invasive, exotic or problematic flora and fauna
- Goal 4: Restore native vegetation and maintain natural habitats
- Goal 5: Develop a plan for public use
- Goal 6: Facilitate uses of the site for educational purposes
- **Goal 7:** Provide a plan for security and disaster preparedness

GOAL 1: ELIMINATE OR SIGNIFICANTLY REDUCE HUMAN IMPACTS TO INDIGENOUS FLORA AND FAUNA

In addition to the chain-link fence on the western border of the preserve and the recently installed fence on the northern border of the preserve, the following actions will be performed:

<u>Action Item 1.1</u> Install signs encouraging people to stay on any future public access trails situated on the Logan Woods Preserve.

Action Item 1.2 Identify locations of rare and listed native plant species.

Rare and listed species will be monitored by staff and changes in populations will be noted in management logs. If listed plant populations start to decline, and management actions are warranted or applicable, those actions will be taken. Trails will be constructed to avoid areas where rare and listed species exist.

Action Item 1.3 Enforce regulations prohibiting trash or dumping in the preserve.

Staff will monitor the trails on a regular basis and if excessive dumping or littering start to occur, enforcement actions will be sought through the Sheriff's Department.

Action Item 1.4 Identify actual and potential locations of resident animal life and take steps such as locating visitor amenities away from animal nesting sites.

<u>Action Item 1.5</u> Avoid non-target damage to native plants and animals, especially rare species, during invasive, exotic plant treatments.

Licensed County or State contractors will be monitored closely to ensure the proper herbicide applications are being utilized while treating the site. From 2008 on, staff will prohibit the use of Imazapyr containing herbicides such as Arsenal on the preserve. This type of herbicide has potentially caused a great deal of non-target damage throughout the state.

<u>Action Item 1.6</u> Note and research all site development occurring adjacent to Logan Woods Preserve to determine that the proper site development permits have been obtained and that the site development complies with the permits.

Future activities on adjacent lands may have an impact on the indigenous plant and animal life on the Logan Woods Preserve. As such, all existing local, state, and federal regulations should be strictly followed and enforced during any site development adjacent to the Preserve. It shall be the responsibility of the developer to establish erosion control measures and vegetation protection measures (i.e., protective fencing or barriers). If any site developer working in areas adjacent to the preserve does not take the necessary control measures, construction shall be immediately halted until control measures are put into place and mitigation and/or remediation will be the sole responsibility of the developer. Staff will work together with the Community Development and Environmental Services Department to achieve compliance if problems arise.

GOAL 2: MAINTAIN A VEGETATION/WILDLIFE MONITORING PROGRAM

<u>Action Item 2.1</u> Maintain a long-term biological monitoring program and conduct additional wildlife surveys.

Long-term management of the preserve should be based on biological data. Changes following baseline conditions should be assessed as negative or positive, and management strategies changed appropriately. This section discusses information needs and long-term monitoring needs.

A floristic survey was conducted by Conservation Collier staff. This will comprise the baseline floristic data on which future actions will be based. The site should be inspected by Conservation Collier staff at least twice a year and thoroughly inventoried at regular intervals (ca. 5-10 years) to detect new invasions (by natives or exotics), and extinctions. Areas undergoing extreme restoration should be assessed more frequently. While some wildlife data has been collected, additional baseline data should be collected, especially on invertebrates, small mammals, reptiles, and amphibians. The site manager may contract this work out or enlist the assistance of local educators to coordinate student research projects. Wildlife sampling, like plant sampling, should take place at regular intervals (ca. 5-10 years) to detect long-term trends.

To date, three (3) photo points have been established in and across from the preserve (Figure 11). Locations of photo points have been recorded with a GPS and all photographs taken at these locations have been taken at a standard height and angle of view. One (1) photo point was established within the boundaries of the preserve. During photo documentations of this point, one photo is taken in each of the cardinal directions (north, east, south and west) and a 360-degree panoramic photo is taken. One (1) photo point was established on the eastern side

of Logan Blvd across from the preserve. During photo documentations of this point, a 180-degree panoramic photo is taken from south to north. The third photo point is located on the southern side of Pine Ridge Road across from the preserve. During photo documentations of this point, a 180-degree panoramic photo is taken from west to east. These photos will help to monitor exotic removal and native plant recruitment over time. If necessary, more photo points will be established to aid in management decision activities. Appendix 5 shows before and after photos from these photo points, as well as the most current photo point photos.



Figure 11: Photo Point Locations at Conservation Collier's Logan Woods Preserve

<u>GOAL 3:</u> REMOVE OR CONTROL POPULATIONS OF INVASIVE, EXOTIC OR PROBLEMATIC FLORA AND FAUNA

Action Item 3.1 Acquire services of licensed and qualified contractor(s) for the removal of invasive, exotic or problematic plant species.

Initial exotic removal was conducted in May 2007 and since then, follow-up treatments occurred every 3 months through May 2008, and following that, twice annually through 2013. Pending a plant inventory, maintenance events may be reduced to annually in perpetuity.

The following (Table 8) describes recommended controls of the majority of the Category I and II, invasive, exotics by Langeland and Stocker (2001) as well as staff recommendations. These recommended control methods may be altered by site managers dependent on new information and products available on the control of these species. Staff has added to the table the hand pulling of small seedlings to avoid the overuse of herbicides. Appendix 4 provides a table of the description/biology of these plants from Langeland and Stocker (2001).

Table 8: Invasive, Exotic Plant Species Control Plan for the Logan Woods Preserve: Category I species					
Scientific Name	Common Name(s)	Recommended Control(s)			
Acacia auriculiformis	earleaf acacia	Hand pull seedlings, Basal bark application of 10% Garlon 4 or cut-stump treatment with 50% Garlon 3A.			
Cupaniopsis anacardioides	carrotwood	Hand pull seedlings, basal bark application of 100% Pathfinder II, or 10%-20% Garlon 4 diluted with oil; or cut stump application of 10% Garlon 3A, 100% Brush-B-Gon, 100% Roundup Pro, 100% Rodeo, or equivalent glyphosate containing product, or 100% Pathfinder II.			
Dioscorea air-potato		A basal stem application of Garlon 4 is recommended although cut-stem treatments with 50% Garlon 3A or 10% Garlon 4 are also effective. If bulbils are present on vines, a basal bark treatment should be used because it will translocate into the bulbils. Collect bulbils from the ground and remove from site. Apply 10% Garlon 4 to stems emerging from tubers. Hand pulling followed by treatment of re-sprouts has also been effective. Foliar applications of Garlon 1%-2% 3A has been effective. Several applications throughout the growing season may be necessary.			
Lygodium microphyllum	old world climbing fern	Control immediately upon sighting. Thoroughly spray foliage to wet with 1.25% Garlon 4 (4 pt per acre), 0.6% Roundup Pro (maximum 5 pt/acre), or 1.0%-3.0% Rodeo (maximum 7 pt per acre). Only Rodeo can be used if plants are growing in aquatic sites. The poodle cut method may also be used for plants growing high into trees- cut vines and treat lower portions. Do not apply when plants are under environmental stress.			

Table 8 cont'd: Invasive, Exotic Plant Species Control Plan					
for the	Logan Woods Pres	serve: Category I species (continued)			
Scientific Name	Common Name(s)	Recommended Control(s)			
Melaleuca quinquenervia	melaleuca, punk tree, paper bark	For seedlings and saplings: (1) hand pull, being sure not to break plant off of root system and remove or place in piles to help reduce the chance that they will re-root or; (2) Treat with foliar, low volume spot application of 5% Rodeo. For mature trees: (1) Fell large trees with chain saw leaving a level surface, or fell small trees with machete and treat with triclopyr or glyphosate or aquatic Garlon (renovate) products according to frill and girdle directions on SLN label. Use aquatic versions where standing water is present. Monitor for resprouting and retreat as necessary. (3) Mature trees are very difficult to control with foliar applications.			
Rhodomyrtus downy rose myrtle		Hand pull seedlings, basal bark application of 10%-20% Garlon 4 or Foliar of 6qt per acre of Vanquish (dicamba)			
Rhynchelytrum repens	rose natal grass	Foliar-2.5% Glyphosate mixed in water with non-ionic surfactant, treat in spring prior to seed set			
Schinus terebinthifolius	Brazilian pepper	Hand pull seedlings. Cut-stump treatment with 50% Garlon 3A, 10% Garlon 4 or a basal bark application of 10% Garlon 4. Foliar application of Garlon 4, Garlon 3A, Roundup Pro, Roundup Super Concentrate, or Rodeo, according to label directions may be used where appropriate. Glyphosate products are less effective when used alone in spring and early summer. Use Rodeo where plants are growing in aquatic sites.			
Syzygium cumini java plum, jambolan		Mature trees may take up to 9 months to die. Cut-stum treatment with 50% Garlon 3A or 10% Garlon 4, or use a basa bark treatment with 10% Garlon 4.			
Tradescantia spathacea oyster plant		Hand pull and remove from site.			
Urena lobata ceasar's weed		Hand pull seedlings, Foliar treatment with 2-5% Glyphosate in water can be sprayed on young plants. Its best to treat in the spring or summer prior to seed maturation.			

Vines - particularly muscadine (*Vitis rotundifolia*) - may become abundant after mechanical treatments or exotic plant removal. This native vine, already present in low densities, can become invasive after disturbances - forming dense colonies, killing hardwoods and palms, climbing into canopy species, and persisting for years. *Vitis* sp. should be controlled by cutting and foliar treat with herbicides if its populations start to take over. This has not occurred, but will be monitored with notation in the management site activity log maintained by the site manager.

GOAL 4: RESTORE NATIVE VEGETATION AND MAINTAIN NATURAL HABITATS

<u>Action Item 4.1</u> Maintain a revised GIS map and description of FNAI natural communities and disturbed areas on the property.

Maintaining updated maps will help to guide restoration efforts.

Action Item 4.2 Plant additional native plant species in their appropriate habitats

Periods following exotic removal are essential to the recruitment of native plants. If native plant recruitment is not sufficient from the surrounding, intact seed source, efforts will be made to plant indigenous flora in appropriate habitats. Natural area restoration of Logan Woods Preserve should include only site-specific native plant material that has been determined to be non-problematic at the site and whenever possible, site-specific seed sources should be utilized. Planting should occur in early June of each year at the start of rainy season. Recommended date to start replanting is June of 2009. This will be contracted out or volunteer work days will be held to involve neighbors and scout groups. Grants may be sought to assist in funding depending on cost. No additional plantings have been deemed necessary up to time of this plan update in 2013.

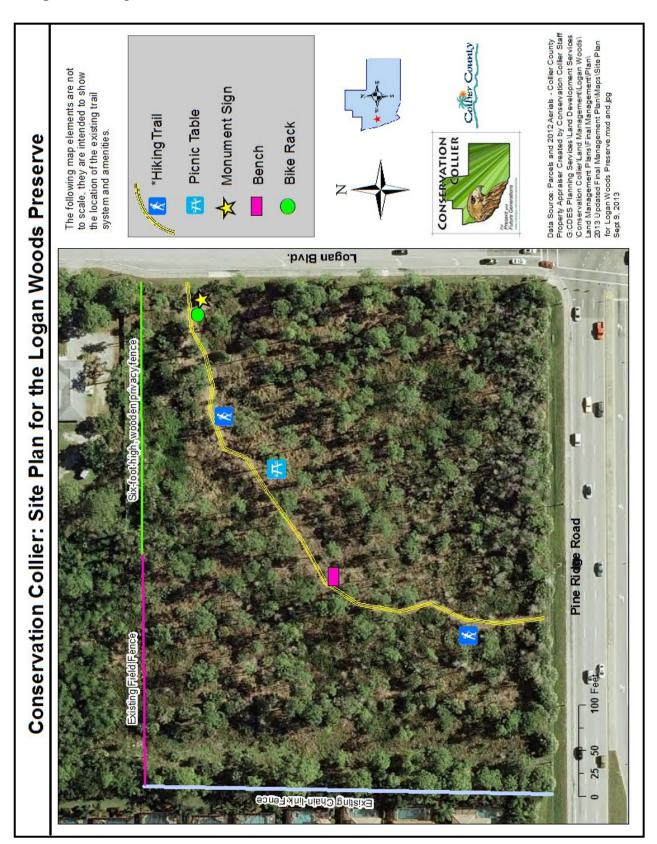
GOAL 5: DEVELOP A PLAN FOR PUBLIC USE

Action Item 5.1 Develop Access and Required Facilities for Intended Public Uses

A parking lot is not planned to be constructed on the site due to the amount of wetlands present, and to the small size of the site. Parking for the site is available along Sycamore Drive to the north of the site and many neighbors may walk or bike to the site. ADA (American with Disabilities Act) access is available around the outside perimeter via the sidewalks along Logan Blvd. and Pine Ridge Road. Additional access features are depicted in the conceptual level master plan (Figure 12).

A trailhead into the preserve has been created off the sidewalk bordering Logan Blvd. An interpretive sign and bike rack are located just west of the ROW easement off Logan Blvd. A trail arches in a southwesterly direction and connects to the sidewalk north of Pine Ridge Road. A picnic table and benchhave been installed. The main trail is approximately 840 feet long.

Figure 12. Logan Woods Preserve Site Plan



GOAL 6: FACILITATE USES OF THE SITE FOR EDUCATIONAL PURPOSES

Actions Item 6.1 Develop interpretive signage to educate preserve visitors.

Once a trail system is complete, site specific signage will be developed to educate visitors on plant identification and ecosystem information. A specific sign will be made about invasive exotics with before and after photos to show how the site was transformed. This sign may also illustrate the partnerships involved in removing the exotics in this area.

Action Item 6.2 Provide preserve brochures in rainproof box on site.

An educational brochure outlining the native plant communities present at the preserve will be created by County staff. It will also provide information about invasive exotics. A rainproof box will be installed near the preserve entrance(s). The box will be inspected monthly by the Preserve Manager and refilled as necessary.

GOAL 7: PROVIDE A PLAN FOR SECURITY AND DISASTER PREPAREDNESS

Action Item 7.1 Discourage visitation to the park at night.

A sign designating park hours as dawn to dusk had been installed at the entrance to the preserve off Logan Blvd. and adjacent landowner and homeowner association have been provided an emergency phone number if they detect human activity on the preserve after hours. If problems arise, the Collier County Sheriff's Office will be contacted to patrol the area on a routine basis.

Action Item 7.2 Survey trees along the trail and the perimeter of the property annually for damage

Staff will utilize the services of a certified arborist, which could be a staff member, to determine diseased, weak, or damaged trees/limbs surrounding the trails, benches and picnic tables that should be removed for safety reasons and prior to hurricane season. This activity is intended to reduce the risk of visitor injury. There are also some melaleuca trees that were killed in place on the private property adjacent to the preserve. The property owner has granted permission to cut down any of the dead trees that may start to lean towards the preserve or the Vineyards community that could potentially damage either fence.

Action Item 7.3 Visit preserve within 48 hours after a storm event to assess damage.

Staff will take photos of damage and fill out appropriate Collier County Risk Management Department forms. If damage is extensive, the preserve will be closed until public safety hazards are cleared.

Action Item 7.4 Promptly clear storm debris from preserve.

If necessary, a Collier County emergency debris removal contractor will be contracted as soon as possible after the storm to schedule clean-up. Removal of debris and damaged or downed trees along the trail system may be needed. Downed trees and limbs that do not appear to be a public safety

hazard will be cleared at the discretion of the Preserve Manager. The trees that may have fallen into the road ways or adjacent sidewalks will be the responsibility of the Transportation Department as they own the easement. As much hurricane debris as possible will be chipped and retained on-site — to be used as mulch for the trail.

4.5 Operational Plan for the Logan Woods Preserve

This section provides management recommendations for operation of the Logan Woods Preserve. It discusses maintenance and budgeting needs, the possibilities for contracting the restoration activities, coordination, and other management issues.

4.5.1 Maintenance

The primary maintenance activities for the preserve will include maintaining the trail, fence and signage and to control dumping and littering within and around the preserve. The mulched portions of the trail will be replenished every few years as the mulch breaks down. The Sheriff's Department Weekend Work Program crews can be utilized to lay mulch and to pick up debris within the preserve and along the two main roadways. The garbage cans on site will also need to be emptied on a weekly or bi-weekly basis, this can be done by Program staff or will be contracted out.

4.5.2 Estimated Annual Costs and Funding Sources

Preliminary budget estimates for Logan Woods Preserve include cost breakdowns associated with resource restoration and management. The funding source identified for the restoration and management activities is the Conservation Collier Program Management Trust Fund. Table 9 shows the activities planned for the next ten years and the initial and annual cost estimate of each activity. Private and public organizations may also provide funding for specific projects.

Funding already secured and utilized for management activities at Logan Woods Preserve include a grant from the Florida DEP Bureau of Invasive Plant Management (\$38,000) to conduct the initial exotic removal and/or treatment. Additional grants may be sought to supplement existing management funding to possibly fund trail construction, supplemental planting and signage. Staff will also continue to utilize the Collier County Sheriff's Department Weekend Work program for certain labor projects and may also separately involve the County Scout programs for trail enhancement or other related projects.

The budget in Table 9 represents the actual and unmet budgetary needs for managing the lands and resources of the preserve. This budget was developed using data from Conservation Collier and other cooperating entities, and is based on actual and estimated costs for land management activities, equipment purchase and maintenance, and for development of fixed capital facilities. The budget below considers available funding and is consistent with the direction necessary to achieve the goals and objectives for Logan Woods Preserve.

Table 9: Estimated Budget Table

Resource Management Activity	2019	2020	2021	2022	2023
Exotic Species Control	\$500	\$500	\$500	\$500	\$500
Cultural Resource Management	\$0	\$0	\$0	\$0	\$0
Tree Trimming	\$0	\$1,000	\$500	\$500	\$500
Debris Removal	\$0	\$1,000	\$1,000	\$1,000	\$500
Trail Maintenance	\$0	\$1,000	\$0	\$1,000	\$0
Subtotal	\$1,950	\$3,500	\$2,000	\$3,000	\$1,500
Restoration					
Planting Projects	\$0	\$0	\$0	\$0	\$0
Subtotal	\$0	\$0	\$0	\$0	\$0
Capital Outlay					
Equipment	\$200	\$0	\$0	\$200	\$0
Signs	\$0	\$200	\$0	\$0	\$0
Subtotal	\$200	\$200	\$0	\$200	\$0
Visitor Services/Recreation					
Brochures	\$0	\$100	\$100	\$100	\$100
Subtotal	\$0	\$100	\$100	\$100	\$100
Total	\$2,150	\$3,800	\$2,100	\$3,300	\$1,600

4.5.3 Potential for Contracting Restoration and Management Activities by Private Vendors

A significant number of Logan Woods Preserve management operations and restoration activities can be considered for outsourcing. Restoration and management activities that can be considered for outsourcing to private entities are listed in Table 10.

Table 10: Potential Contracting for Restoration and Management Activities					
Activity	Approved	Conditional	Rejected		
Fence, and trail maintenance	X				
Fence installation	X				
Plant and wildlife inventory and monitoring		X			
Listed species mapping and needs assessment		X			
Restore/enhance encroachment and ruderal areas		X			
Reduce exotic species	X				
Literature development and printing		X			
Interpretive signs development and installation		X			
Trail and/or boardwalk installation	X				
Law enforcement and patrol	X				

5.0 Literature Cited

- Brandt, L. A. and F. J. Mazziotti. 2005. Marine toads (*Bufo marinus*). University of Florida Cooperative Extension Service Document WEC11. 4pp. University of Florida, UF/IFAS Extension Digital Information Source (EDIS) Database. Available from http://edis.ifas.ufl.edu/pdffiles/UW/UW04600.pdf (accessed November 2007).
- Campbell, T. 2001. The brown anole. Institute for Biological Invaders: Invader of the Month. University of Tennessee, Knoxville, TN. Available from http://invasions.bio.utk.edu/invaders/sagrei.html (accessed November 2007).
- Campbell, T. S. 1996. Northern range expansion of the brown anole, *Anolis sagrei*, in Florida and Georgia. Herp. Review 27:155-157.
- Campbell, T. S. 2000. Analyses of the effects of an exotic lizard (*Anolis sagrei*) on a native lizard (*Anolis carolinensis*) in Florida, using islands as experimental units. Ph.D. Dissertation, University of Tennessee, Knoxville, TN.
- Churchill, M. 2003. Giant marine toad (*Bufo marinus*) Introduced Species Summary Project. Columbia University, New York, NY. Available from http://www.columbia.edu/itc/cerc/danoff-burg/invasion bio/inv spp summ/Bufo marinus.html (accessed December 2007).
- Collier County Environmental Services Department. January, 2006. Conservation Collier Logan Woods Interim Management Plan
- Collins, L. and R. H. Scheffrahn. 2005. Red Imported Fire Ant, *Solenopsis invicta* Buren (Insecta: Hymenoptera: Formicidae: Myrmicinae). 9pp. Featured Creatures from the Entomology and

- Nematology Department, Florida Cooperative Extension Service Document EENY-195. Institute of Food and Agricultural Sciences, University of Florida. Available from http://edis.ifas.ufl.edu/IN352
- Florida Exotic Pest Plant Council (FLEPPC). 2007. List of Florida's invasive plant species. Florida Exotic Pest Plant Council. Available from http://www.fleppc.org/list/07list_ctrfld.pdf (accessed October 2007).
- Florida Fish and Wildlife Conservation Commission (FFWCC). 2001. Impacts of feral and free-ranging domestic cats on wildlife in Florida. Tallahassee, FL. Available from http://www.floridaconservation.org/viewing/articles/cat.pdf (accessed October 2007)
- Florida Natural Areas Inventory (FNAI) and Florida Department of Natural Resources (FDNR) 1990. Guide to the Natural Communities of Florida. Florida Natural Areas Inventory and Florida Department of Natural Resources.
- Florida Natural Areas Inventory (FNAI). 200??. Managed Area Tracking Record and Element Occurrence Summary for xxx. FNAI, Tallahassee, Florida.
- ASCGeosciences 2005. Geoenvironmental Services Report Phase I Environmental Site Assessment. McIntosh parcels, Pine Ridge Road and Logan Boulevard South Naples, Collier County, FL. ASC Project No. 05E3072. ASC Document 050732L.
- Johnson, S. 2007. The Cuban treefrog (Osteopilus septentrionalis) in Florida. Department of Wildlife Ecology and Conservation Publication WEC218. 8pp. Florida Cooperative Extension Service, Institute of Food and Agricultural Sciences (IFAS), University of Florida. Available from http://edis.ifas.ufl.edu/UW259 (accessed December 2007)
- Karim, A. 2007. Status and use of tropical hardwood hammocks and forested residential areas as habitat for resident and Neotropical migratory birds in the Florida Keys. Master of Science Thesis. University of Florida, Gainesville, FL. 61pp.
- Langeland, K. A., and R. K. Stocker. 2001. Control of non-native plants in natural areas of Florida. University of Florida Cooperative Extension Service Document SP 242. 34pp. University of Florida, UF/IFAS Extension Digital Information Source (EDIS) Database. Available from http://edis.ifas.ufl.edu/pdffiles/WG/WG20900.pdf (accessed December 2007).
- Larson, B. C., J. H. Frank, G. M. Allen, M. B. Main. 2006. Florida's native bromeliads. University of Florida Cooperative Extension Service Circular 1466. 10pp. University of Florida, UF/IFAS Extension Digital Information Source (EDIS) Database. Available from http://edis.ifas.ufl.edu/UW205 (accessed November 2007).
- Lee, J. C. 1985. *Anolis sagrei* in Florida: Phenetics of a colonizing species I. Meristic characters. Copeia 1985:182-194.
- Luidahl, K., D.J. Belz, L. Carey, R.W. Drew, S. Fisher, and R. Pate. 1990. Soil survey of Collier County area Florida. USDA, Natural Resources Conservation Service; Washington, D.C.
- Masterson, J. 2007. *Felis catus*. Smithsonian Marine Station at Fort Pierce. Fort Pierce, Florida. Available from http://www.sms.si.edu/IRLspec/Felis catus.htm (accessed November 2007).

- National Oceanic and Atmospheric Administration's (NOAA) National Weather Service (NWS). 2008. Hydrologic statement for south Florida, National Weather Service: Miami, FL. 1145 am EST thu Feb 21 2008. Available from http://www.nws.noaa.gov/oh/hic/current/drought/mfl.htm (accessed February 2008)
- Schwartz, A. and R. W. Henderson. 1991. Amphibians and reptiles of the West Indies: descriptions, distributions, and natural history. University of Florida Press, Gainesville.
- Stimac J. L., and S. B. Alves. 1994. Pest Management in the Subtropics: Biological Control A Florida Perspective. (Rosen D, Bennett FD, Capinera JL, Ed.) pp. 353-380. Intercept Limited, Andover, Hants SP10 1 YG, UK.
- State University System of Florida. 2004 Publication of Archival Library and Museum materials. Aerial Photography of Florida. Available from http://www.uflib.ufl.edu/digital/collections/flap/(accessed February 2008).
- United States Geological Survey (USGS). 1958. Belle Mead NW, Florida 7.5 Minute Series Topographic Quadrangle.
- URS in association with: The Institute for Regional Conservation (IRC). 2006. Railhead Scrub Preserve Land Management Plan: managed by Conservation Collier Program Collier County, FL. June 2007 March 2017
- Willcox, E. and W. M. Giuliano. 2006. Red Imported Fire Ants and Their Impacts on Wildlife. Department of Wildlife Ecology and Conservation Publication WEC 207. Florida Cooperative Extension Service, Institute of Food and Agricultural Sciences (IFAS), University of Florida. Available http://edis.ifas.ufl.edu/UW242
- Wunderlin, R. P., and B. F. Hansen. 2004. Atlas of Florida vascular plants. [S.M. Landry and K.N. Campbell (application development), Florida Center for Community Design and Research]. Institute for Systematic Botany, University of South Florida, Tampa. Available from http://www.plantatlas.usf.edu/.

Appendix 1. Deed and Legal Description of the Property

CONSERVATION COLLIER Property Identification Number: 38391000008 & 38391080002

3717208 OR: 3911 PG: 3610 RECORDED in OFFICIAL RECORDS of COLLIER COUNTY, FL 10/14/2005 at 08:31AM DWIGHT B. BROCK, CLBRK

CONS REC FEB 27.00 DOC-.70 4984.00 COPIES 3.00

Prepared by: Ellen T. Chadwell, Esquire Office of the County Attorney 3301 East Tamiami Trail Naples, Florida 34112 (941) 774-8400

Retn: REAL ESTATE SERVICES BX7 8917/CINDY INTER OFFICE

WARRANTY DEED

THIS WARRANTY DEED is made this 23rd day of September 2005, by ROSS W. MCINTOSH, AS TRUSTEE UNDER THE PRL NORTHWEST LAND TRUST AGREEMENT DATED APRIL 1, 1986, whose address is 720 Goodlette Road North, Suite 303, Naples, FL 34102-5656, (hereinafter referred to as "Grantor"), to COLLIER COUNTY, a political subdivision of the State of Florida, its successors and assigns, whose post office address is 3301 Tamiami Trail East, Naples, Florida, 34112 (hereinafter referred to as "Grantee").

(Wherever used herein the terms "Grantor" and "Grantee" include all the parties to this instrument and their respective heirs, legal representatives, successors and assigns.)

WITNESSETH: That the Grantor, for and in consideration of the sum of Ten Dollars (\$10.00) and other valuable consideration, receipt whereof is hereby acknowledged, hereby grants, bargains, sells, aliens, remises, releases, conveys and confirms unto the Grantee, all that certain land situate in Collier County, Florida, to wit:

See Attached Exhibit "A" which is incorporated herein by reference.

Subject to easements, restrictions, and reservations of record.

THIS IS NOT HOMESTEAD PROPERTY.

TOGETHER with all the tenements, hereditaments and appurtenances thereto belonging or in anywise appertaining.

TO HAVE AND TO HOLD the same in fee simple forever.

AND the Grantor hereby covenants with said Grantee that the Grantor is lawfully seized of said land in fee simple; that the Grantor has good right and lawful authority to sell and convey said land; that the Grantor hereby fully warrants the title to said land and will defend the same against the lawful claims of all persons whomsoever; and that said land is free of all encumbrances except as noted above.

IN WITNESS WHEREOF, the said Grantor has signed and sealed these presents the day and year first above written.

(Signature)

Vamela

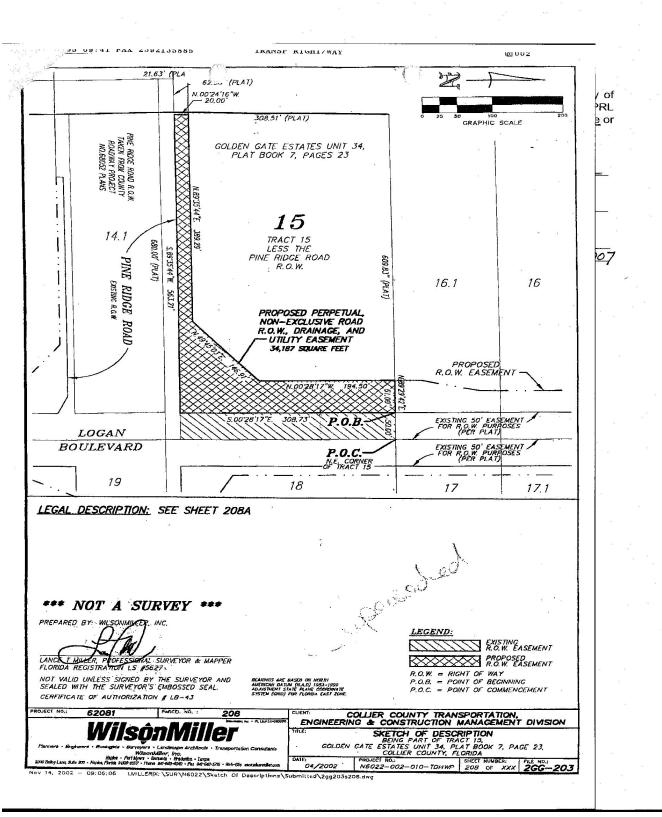
Suzanne Howard

(Printed Name)

ROSS W. MCINTOSH, as Trustee under the PRL Northwest Land Trust Agreement dated April 1, 1986

THIS CONVEYANCE ACCEPTED BY THE BOARD OF COUNTY COMMISSIONERS, COLLIER COUNTY, FLORIDA, PURSUANT TO AGENDA, DATED: 4\3\05 ITEM NO. 16 Af

OR: 3911 PG: 3611



** OR: 3911 PG: 3612 ***

EXHIBIT "A"

PROPERTY IDENTIFICATION NUMBER: 38391000008 & 38391080002

LEGAL DESCRIPTION:

All of Tract 15, Golden Gate Estates, Unit No. 34, in accordance with and subject to the plat recorded in Plat Book 7, Page 23, Public Records of Collier County, Florida.

LESS

All that part of Tract 15, Golden Gate Estates, Unit 34, according to plat thereof recorded in Plat Book 7, Page 23, of the Public Records of Collier County, Florida, and being more particularly described as follows:

Beginning at the Northeast corner of said Tract 15; Thence along the East line of said Tract 15 South 00°28'17" East 330.00 feet; Thence along the South line of said Tract 15 South 89°29'42" West 680.00 feet; Thence along the West line of said Tract 15 North 00°30'18" West 21.63 feet; Thence along the North line of said Tract 15 North 89°32'48" East 66.80 feet; Thence leaving said North line North 00°24'16" West 20.69 feet: Thence North 89°35'44" East 389.28 feet; Thence North 49°45'03" East 146.91 feet; Thence North 00°28'17" West 194.50 feet to the North line of said Tract 15: Thence along the North line of said Tract 15 North 89°29'42" East 111.00 feet to the Point of Beginning.

AND

South 150 feet of Tract 16, Unit 34, Golden Gate Estates, according to plat thereof recorded in Plat Book 7, Page 23, of the Public Records of Collier County, Florida.

LESS

All that part of the South 150 feet of Tract 16, Golden Gate Estates, Unit 34, according to plat thereof recorded in Plat Book 7, Page 23, of the Public Records of Collier County, Florida, and being more particularly described as follows:

Beginning at the Southeast corner of said Tract 16; Thence along the South line of said Tract South 89°29'42" West 111.00 feet; Thence leaving said South Tract line North 00°28'17" West 38.35 feet; Thence North 13°01'28" East 85.70 feet; Thence North 00°28'17" West 28.33 feet; Thence North 89°29'42" East 91.00 feet; Thence along the East line of said Tract 16 South 00°28'17" East 150.00 feet to the Point of Beginning.

Appendix 2. List of Plant Species Observed at the Logan Woods Preserve

Logan Woods by Maureen S. Bonness

September 2, 2020

			September 2, 2020						_
2009	2014	2020	Scientific Name (prior name)	Common Names	Native	Not Native	State	FNAI	FLEPPC
	×		Abrus precatorius	Rosary-pea, Crab-eyes		-√			- 1
х	x	×	Acacia auriculiformis	Earleaf acacia		-√			1
Х	×	×	Acer rubrum	Red maple	N				
х		×	Amphicarpum muhlenbergianum	Blue maidencane	N				
		×	Andropogon glomeratus var. pumilus	Bushy bluestem	N				П
	×		Andropogon virginicus	Broomsedge bluestem	N				П
х			Ardisia escallonioides	Marlberry	N				
	х		Aristida stricta (=A. beyrichiana)	Southern wiregrass	N				
х	х	х	Baccharis halimifolia	Saltbush, Groundsel tree, Sea-myrtle	N				
х	×	х	Bidens alba	Spanish-needles	N				
		X	Boehmeria cylindrica	False nettle, Bog hemp	N				\Box
х	×	X	Callicarpa americana	American beautyberry	N				\Box
		X	Caperonia castaneifolia	Chestnutleaf falsecroton	N				\Box
х	х	X	Cassytha filiformis	Lovevine, Devil's gut	N				\vdash
^	_^	x	Cenchrus spinifex (=C. incertus)	Coastal sandbur	N				\Box
х	_	X	Centella asiatica	Coinwort, Spadeleaf	N				\vdash
^	х	X	Cephalanthus occidentalis	Buttonbush	N		_		\vdash
	_^	X	Chamaecrista sp.	Partridge pea	N		_		Н
	x	×	Chiococca alba (=C. parvifolia)	Pineland snowberry	N	\vdash	_		\vdash
		X	Chromolaena odorata	Jack-in-the-bush	N		_		\vdash
	_	X	Chrysobalanus icaco	Coco plum	N		_		\vdash
	_	_	Cirsium sp.	Thistle	N	\vdash	_		$\vdash\vdash$
		X	Cladium iamaicense		N	\vdash	_		$\vdash\vdash$
Х	X	X		Sawgrass		\vdash	_		$\vdash\vdash$
	X		Conyza canadensis	Canadian horseweed	N	\vdash	_		$\vdash\vdash$
Х	X	X	Crinum americanum	Swamp lily	N	\vdash	_		$\vdash\vdash$
		X	Croton glandulosus var.	Vente conmigo	N				
			septentrionalis (=var. glandulosus)	0		,			
Х	X	X	Cupaniopsis anacardioides	Carrotwood	NI.	√	_		
		X	Cyperus haspan	Haspan flatsedge	N	\vdash	_		$\vdash\vdash\vdash$
		X	Cyperus ligularis	Swamp flatsedge	N		_		$\vdash\vdash\vdash$
Х			Cyperus sp.	Flatsedge		,	_		$\vdash\vdash$
		X	Desmodium incanum	Beggar's-ticks		√	_		$\vdash\vdash\vdash$
Х			Desmodium sp	Beggar's-ticks					\vdash
	X		Dichanthelium acuminatum	Tapered witchgrass	N		_		\vdash
		X	Dichanthelium commutatum	Variable witchgrass	N		_		\vdash
	×	X	Dichanthelium portoricense (= D.	Hemlock witchgrass	N				
			sabulorum)						\sqcup
	X		Dichanthelium sp.	Witchgrass					\vdash
		×	Dichanthelium strigosum var.	Roughhair witchgrass	N				
			glabrescens						$\vdash \vdash$
		X	Dichondra carolinensis	Carolina ponysfoot	N				\sqcup
X	X	X	Diodia virginiana	Buttonweed, Virginia buttonweed	N				\square
Х			Dioscorea bulbifera	Air potato		√			- 1
		X	Eclipta prostrata	False daisy	N				\sqcup
		X	Eleocharis atropurpurea	Purple spikerush	N				\sqcup
		X	Emilia sonchifolia	Lilac tassleflower		√			
х		X	Encyclia tampensis	Florida butterfly orchid	N				
		Х	Eragrostis elliottii	Elliott's lovegrass	N				
	X	X	Erechtites hieraciifolius	Fireweed, American burnweed	N				
		х	Erigeron quercifolius	Southern-fleabane, Oakleaf fleabane	Ν				
х			Eugenia rhombea	Red stopper	Ν		Е	S1	
									-

Appendix 3. FNAI Report

FNAI Biodiversity Matrix

Page 1 of 3



1018 Thomasville Road Suite 200-C Tallahassee, FL 32303 850-224-8207 850-681-9364 fax www.fnai.org

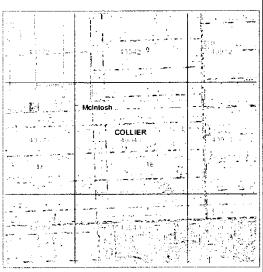
Florida Natural Areas Inventory
Biodiversity Matrix Query Results
UNOFFICIAL REPORT
Created 2/15/2008

(Contact the FNAI Data Services Coordinator at 850.224.8207 for information on an official Standard Data Report)

NOTE: The Biodiversity Matrix includes only rare species and natural communities tracked by FNAI.

Report for 1 Matrix Unit: 40541

atural Areas



Descriptions

DOCUMENTED - There is a documented occurrence in the FNAI database of the species or community within this Matrix Unit.

DOCUMENTED-HISTORIC - There is a documented occurrence in the FNAI database of the species or community within this Matrix Unit; however the occurrence has not been observed/reported within the last twenty years.

LIKELY - The species or community is *known* to occur in this vicinity, and is considered likely within this Matrix Unit because:

- documented occurrence overlaps this and adjacent Matrix Units, but the documentation isn't precise enough to indicate which of those Units the species or community is actually located in; or
- there is a documented occurrence in the vicinity and there is suitable habitat for that species or community within this Matrix Unit.

POTENTIAL - This Matrix Unit lies within the known or predicted range of the species or community based on expert knowledge and environmental variables such as climate, soils, topography, and landcover.

Matrix Unit ID: 40541 0 Documented Elements Found

0 Documented-Historic Elements Found

1 Likely Element Found

Scientific and Common Names	Global Rank	State Rank	Federal Status	State Listing	
Mycteria americana Wood Stork	G4	52	LE	LE	

http://data.labins.org/mapping/FNAI_BioMatrix/GridSearch.cfm?sel_id=40541&extent=6... 2/15/2008

FNAI Biodiversity Matrix

Page 2 of 3



Matrix Unit ID: 40541

20 Potential Elements for Matrix Unit 40541 Scientific and Common Names	Global Rank	State Rank	Federal Status	State Listing
Athene cunicularia floridana Florida Burrowing Owl	G4T3	S 3	N	LS
Drymarchon couperi Eastern Indigo Snake	G3	S3	LT	LT
Elytraria caroliniensis var. angustifolia Narrow-leaved Carolina Scalystem	G4T2	S2	N	N
Eumops floridanus Florida bonneted bat	G1	S1	N	LE
Gopherus polyphemus Gopher Tortoise	G3	\$3	N	LS
<i>Lechea cernua</i> Nodding Pinweed	G 3	53	N	LT
Linum carteri var. smallil Carter's Large-flowered Flax	G2T2	52	N	LE
Mesic flatwoods	G4	S 4	N	N
Mustela frenata peninsulae Florida Long-tailed Weasel	G5T3	S 3	N	N
<u>Nemastylis floridana</u> Celestial Lily	G2	S2	N	LE
<i>Nolina atopocarpa</i> Florida Beargrass	G3	S 3	N	LT
Picoides borealis Red-cockaded Woodpecker	G3	S2	LE	LS
<i>Polyrrhiza lindenii</i> Ghost Orchid	G2G4	\$2	N	LE
<i>Puma concolor coryi</i> Florida Panther	G5T1	S 1	LE	LE
Rana capito Gopher Frog	G3	S 3	N	LS
Rostrhamus sociabilis plumbeus Snail Kite	G4G5T3Q	S 2	LE	LE
Roystonea elata Florida Royal Palm	G2G3	\$2	N	LE
Sceloporus woodi Florida Scrub Lizard	G 3	S 3	N	N
<i>Sciurus niger avicennia</i> Mangrove Fox Squirrel	G5T2	52	N	LT
Ursus americanus floridanus Florida Black Bear	G5T2	S2	N.	LT*

Disclaimer

The data maintained by the Florida Natural Areas Inventory represent the single most comprehensive source of information available on the locations of rare species and other significant ecological resources statewide. However, the data are not always based on comprehensive or site-specific field surveys. Therefore, this information should not be regarded as a final statement on the biological resources of the site being considered, nor should it be substituted for on-site surveys. FNAI shall not be held liable for the accuracy and completeness of these data, or opinions or conclusions drawn from these data. FNAI is not inviting reliance on these data. Inventory data are designed for the purposes of conservation planning and scientific research and are not intended for use as the primary criteria for regulatory decisions.

Unofficial Report

These results are considered unofficial. FNAI offers a Standard Data Request option for those needing certifiable data.

http://data.labins.org/mapping/FNAI_BioMatrix/GridSearch.cfm?sel_id=40541&extent=6... 2/15/2008

Appendix 4. Description/ Biology of Category I Invasive, Exotic Plants Found on the Logan Woods Preserve

- Description/biology of these plants from Langeland and Stocker (2001).
- > FLEPPC defines Category I plants as those that alter native plant communities by displacing native species, change community structures or ecological functions, or hybridize with natives.

Description/ Biology of Category I Invasive, Exotic Plants Found on the Logan Woods Preserve					
Scientific Name	Common Name(s)	Description/ Biology			
Acacia auriculiformis	Earleaf acacia	A frequent invader of pinelands and disturbed sites.			
Dioscorea bulbifera	Air-potato	heart-shaped leaves; dies back to tubers in winter in response to shortened day length, resprouts in spring from tubers; all three species produce aerial bulbils in late summer, early fall.			
Lygodium microphyllum	Old world climbing fern	Fern with twining, climbing fronds, leaflets unlobed. One of the most serious natural area weed in Florida.			
Melaleuca, Punk Tall, highly invasive seed production; s		Tall, highly invasive tree in freshwater wetlands; extremely high seed production; seeds dispersed by wind following natural or mechanical disturbance.			
Rhodomyrtus tomentosaDowny rose myrtleCupaniopsis ana cardioidesCarrotwood		A very aggressive evergreen shrub to 6 ft tall. Identified by opposite, simple entire leaves, which are glossy green above, densely soft-hairy below, with three main veins form blade base; round, dark purple fruit with sweet aromatic flesh.			
		Invades interior of hammocks; added to Florida Noxious List in 1999; bird dispersed.			
Schinus terebinthifolius	Brazilian pepper	Dioecious; female trees produce enormous quantities of bird- dispersed fruit; seed germinate readily; some people experience allergic reactions to the sap.			
Syzygium cumini Java plum, Jambolan Large t		Large trees, bird- and mammal-dispersed fruits.			
Tradescantia spathacea	Oyster plant	Succulent with sword-shaped rosettes of leaves green and bright purple leaves.			
Urena lobata Ceasar's weed		Weedy plant, bristly small seeds and spread easily by attaching to humans and animals.			

Appendix 5. Before and After (Exotic Removal) Photographs Taken at Three Photo Point Locations Established for Logan Woods Preserve, with 2013 photos added.

The following photographs were taken at the photo point located within the Logan Woods Preserve.

NORTH





EAST















The following panoramic photographs were taken at the photo point located within the Logan Woods Preserve.



BEFORE EXOTIC REMOVAL



AFTER EXOTIC REMOVAL

The following panoramic photographs were taken at the photo point located on Pine Ridge Road across from the Logan Woods Preserve.



BEFORE EXOTIC REMOVAL



AFTER EXOTIC REMOVAL

The following panoramic photographs were taken at the photo point located on Logan Blvd. across from the Logan Woods Preserve.



BEFORE EXOTIC REMOVAL



AFTER EXOTIC REMOVAL